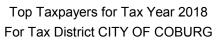


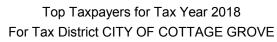
Rank	Party Number	TaxPayer Name	# of Parcels	Tax Amount	Assessed Amt	Market Amt
1	1400229	IP EAT THREE LLC	23	3,759,088.00	307,312,289	309,437,302
2	1423392	CENTURYLINK	190	2,938,362.00	194,881,000	194,881,000
3	1138124	PEACEHEALTH	51	2,232,126.00	680,802,598	1,066,589,888
4	1359672	VALLEY RIVER CENTER	12	2,052,034.00	118,256,977	138,108,450
5	1411830	COMCAST CORPORATION	7	1,861,720.00	110,043,900	110,043,900
6	1437642	SHEPARD INVESTMENT GROUP LLC	205	1,803,844.00	101,359,303	148,910,316
7	1400194	VERIZON COMMUNICATIONS	60	1,753,199.00	110,555,000	110,555,000
8	1130492	NORTHWEST NATURAL GAS CO	89	1,605,648.00	109,010,000	109,010,000
9	1404462	WEYERHAEUSER NR COMPANY	40	1,503,455.00	112,813,809	117,809,039
10	1253045	WEYERHAEUSER COMPANY	1463	1,349,021.00	149,396,104	242,684,564

The software application we use to process property tax information in Lane County, Ascend, assigns party numbers to each individual listed on an account. When new records are entered or current records are updated, the system checks for an exact match on the name. If an exact match is found, the same party number is assigned. If no exact match is found, a new party number is assigned.



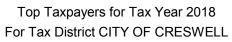
Rank	Party Number	TaxPayer Name	# of Parcels	Tax Amount	Assessed Amt	Market Amt
1	1475892	APEL EXTRUSIONS INC	4	273,213.00	18,173,963	19,463,330
2	1284376	COBURG 5 LLC	7	156,516.00	5,385,994	9,671,919
3	1508760	REARS MFG CO	2	126,139.00	7,884,693	11,173,480
4	1518328	CHAIRMAN WAY LLC	4	100,143.00	6,764,376	6,935,119
5	1317494	GEORGIA 01 LLC	3	88,177.00	5,768,457	7,076,602
6	1430928	LOJO PROPERTIES LLC	3	84,901.00	5,307,996	8,005,037
7	1475593	REARS MANUFACTURING COMPANY	3	74,182.00	5,053,808	5,053,980
8	1494237	EUGENE PREMIER RV RESORT LLC	4	72,750.00	4,546,283	11,101,384
9	1520473	BROOKFIELD HOLDINGS LLC	11	71,504.00	850,647	1,216,948
10	1181338	TRIAD MACHINERY INC	3	61,202.00	4,011,422	6,058,100

The software application we use to process property tax information in Lane County, Ascend, assigns party numbers to each individual listed on an account. When new records are entered or current records are updated, the system checks for an exact match on the name. If an exact match is found, the same party number is assigned. If no exact match is found, a new party number is assigned.



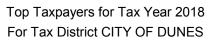
Rank	Party Number	TaxPayer Name	# of Parcels	Tax Amount	Assessed Amt	Market Amt
1	1236746	WAL-MART REAL ESTATE BUSINESS TRUST	1	192,892.00	10,512,872	17,173,796
2	1411819	CHARTER COMMUNICATIONS	1	106,138.00	5,902,900	6,197,886
3	1155475	SAFEWAY INC STORE #1458	3	97,035.00	5,393,489	5,979,807
4	1410565	GREGORY A FALK LLC	1	87,538.00	4,770,983	7,777,648
5	1110613	MAGNOLIA GARDENS ASSISTED	1	79,820.00	4,350,302	4,985,453
6	1169850	STARFIRE LUMBER CO	7	78,366.00	4,465,144	5,321,393
7	1423392	CENTURYLINK	3	76,281.00	4,427,000	4,427,000
8	1192561	WHITTAKER-NORTHWEST PARTNERS	3	70,144.00	3,822,999	4,876,844
9	1459502	HONE INVESTMENTS LLC	1	66,801.00	3,640,764	5,702,772
10	1130492	NORTHWEST NATURAL GAS CO	4	62,945.00	3,653,000	3,653,000

The software application we use to process property tax information in Lane County, Ascend, assigns party numbers to each individual listed on an account. When new records are entered or current records are updated, the system checks for an exact match on the name. If an exact match is found, the same party number is assigned. If no exact match is found, a new party number is assigned.



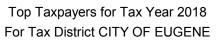
Rank	Party Number	TaxPayer Name	# of Parcels	Tax Amount	Assessed Amt	Market Amt
1	1334690	PLISKA INVESTMENTS LLC	27	81,350.00	5,503,041	7,823,472
2	1423392	CENTURYLINK	4	75,021.00	5,191,000	5,191,000
3	1411819	CHARTER COMMUNICATIONS	1	62,187.00	4,229,800	4,441,177
4	1224388	MALK LLC	4	49,914.00	3,341,715	6,007,868
5	1527648	TKC CCXXXIII LLC	2	42,531.00	2,846,826	5,286,177
6	1464407	NHI-REIT OF OREGON LLC	1	38,251.00	2,560,806	3,198,367
7	1230093	HAMMER BROTHERS LLC	3	35,768.00	2,400,765	2,734,704
8	1112269	MARQUESS PROPERTIES LTD	6	33,348.00	2,232,778	7,128,747
9	1130492	NORTHWEST NATURAL GAS CO	2	30,161.00	2,087,000	2,087,000
10	1490000	TRUJAK LLC	1	29,619.00	1,982,421	5,155,258

The software application we use to process property tax information in Lane County, Ascend, assigns party numbers to each individual listed on an account. When new records are entered or current records are updated, the system checks for an exact match on the name. If an exact match is found, the same party number is assigned. If no exact match is found, a new party number is assigned.



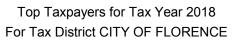
Rank	Party Number	TaxPayer Name	# of Parcels	Tax Amount	Assessed Amt	Market Amt
1	1448137	BANG CHARLES HUNTER JR	3	15,225.00	1,410,012	1,669,192
2	1467642	AT THE LAKE LLC	5	14,800.00	1,330,609	2,950,006
3	1528252	WAHL FRED D & MARCI L	1	12,878.00	1,187,651	1,261,919
4	1467487	CUMMINGS TRUST	2	12,702.00	1,185,024	1,248,245
5	1111959	MARINESI SANTO S TE	5	11,596.00	1,089,388	1,933,806
6	1030269	CENTRAL LINCOLN PUD	1	11,344.00	1,083,000	1,083,000
7	1087433	JACKSON DAVID W & KAREN S	7	10,669.00	937,421	1,375,791
8	1527988	VANDER STOEP-KINNEY FAMILY REVOCABLE TRUST	1	10,170.00	928,545	1,004,118
9	1422775	D B DIMON PROPERTIES LLC	6	9,748.00	859,510	1,324,291
10	1458179	MYERS LANCE MONTFORT	1	9,597.00	869,618	957,947

The software application we use to process property tax information in Lane County, Ascend, assigns party numbers to each individual listed on an account. When new records are entered or current records are updated, the system checks for an exact match on the name. If an exact match is found, the same party number is assigned. If no exact match is found, a new party number is assigned.



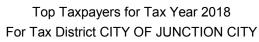
Rank	Party Number	TaxPayer Name	# of Parcels	Tax Amount	Assessed Amt	Market Amt
1	1359672	VALLEY RIVER CENTER	12	2,052,034.00	118,256,977	138,108,450
2	1423392	CENTURYLINK	7	1,475,808.00	86,654,000	86,654,000
3	1411830	COMCAST CORPORATION	1	1,452,097.00	85,182,500	85,182,500
4	1400194	VERIZON COMMUNICATIONS	5	1,447,613.00	86,192,000	86,192,000
5	1437642	SHEPARD INVESTMENT GROUP LLC	80	1,273,770.00	70,401,259	105,150,500
6	1230342	MCKAY INVESTMENT COMPANY LLC	7	1,208,087.00	65,106,378	96,229,253
7	1404462	WEYERHAEUSER NR COMPANY	8	936,685.00	55,991,363	56,483,315
8	1312855	CHASE VILLAGE LLC	4	812,102.00	42,801,284	71,234,702
9	1130492	NORTHWEST NATURAL GAS CO	7	741,768.00	43,690,000	43,690,000
10	1462302	ACC OP LLC GARDEN AVENUE	3	718,430.00	37,822,341	71,591,702

The software application we use to process property tax information in Lane County, Ascend, assigns party numbers to each individual listed on an account. When new records are entered or current records are updated, the system checks for an exact match on the name. If an exact match is found, the same party number is assigned. If no exact match is found, a new party number is assigned.



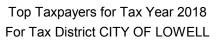
Rank	Party Number	TaxPayer Name	# of Parcels	Tax Amount	Assessed Amt	Market Amt
1	1411819	CHARTER COMMUNICATIONS	1	152,141.00	10,895,200	11,439,668
2	1030269	CENTRAL LINCOLN PUD	8	132,030.00	9,626,000	9,626,000
3	1225849	FRED MEYER STORES INC	1	127,815.00	9,139,221	11,278,779
4	1395935	SPRUCE PARTNERS LLC	16	109,128.00	7,850,308	8,784,326
5	1155476	SAFEWAY INC STORE #363	1	71,895.00	5,140,765	7,843,959
6	1423392	CENTURYLINK	2	66,596.00	4,856,000	4,856,000
7	1134039	OREGON PACIFIC BANKING CO	3	63,278.00	4,530,387	4,836,935
8	1399084	HANSON ROBERT J	8	48,695.00	3,484,130	4,634,464
9	1524327	APIC FLORENCE HOLDINGS LLC	82	48,329.00	3,541,461	4,813,454
10	1532697	L GARY & E LORETTA HOAGLAND FAMILY TRUST	4	45,386.00	3,265,375	3,510,159

The software application we use to process property tax information in Lane County, Ascend, assigns party numbers to each individual listed on an account. When new records are entered or current records are updated, the system checks for an exact match on the name. If an exact match is found, the same party number is assigned. If no exact match is found, a new party number is assigned.



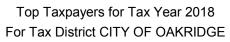
Rank	Party Number	TaxPayer Name	# of Parcels	Tax Amount	Assessed Amt	Market Amt
1	1490447	WINNEBAGO INDUSTRIES INC	8	202,121.00	12,081,190	13,136,516
2	1224271	MID-VALLEY PROPERTIES OF OREGON LLC	1	116,859.00	7,029,942	9,696,779
3	1002559	ACTA LTD	11	88,471.00	5,252,185	9,130,288
4	1155477	SAFEWAY INC STORE #386	2	72,458.00	4,364,839	4,985,221
5	1353924	LOCHMEAD DAIRY INC	2	63,877.00	4,170,405	4,170,405
6	1455486	FC RANGER RE JUNCTION CITY (OR) LLC	1	63,632.00	3,923,019	3,923,019
7	1457922	4 HIM FOOD GROUP LLC	6	62,550.00	9,433,989	10,138,819
8	1423392	CENTURYLINK	5	62,509.00	3,853,000	3,853,000
9	1002557	ACTA LIMITED PARTNERSHIP	6	59,029.00	3,563,549	5,401,163
10	1070483	GUARANTY CHEVROLET CO	1	51,985.00	3,127,320	4,750,000

The software application we use to process property tax information in Lane County, Ascend, assigns party numbers to each individual listed on an account. When new records are entered or current records are updated, the system checks for an exact match on the name. If an exact match is found, the same party number is assigned. If no exact match is found, a new party number is assigned.



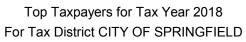
Rank	Party Number	TaxPayer Name	# of Parcels	Tax Amount	Assessed Amt	Market Amt
1	1182000	TU-MAC INC	1	22,136.00	1,704,300	1,704,300
2	1108464	LOWELL INDUSTRIAL DEVELOPMENT	3	17,947.00	1,381,855	1,381,855
3	1531449	GEORGE LIVING TRUST	7	15,461.00	1,026,511	1,645,396
4	1423392	CENTURYLINK	2	14,936.00	1,150,000	1,150,000
5	1350307	VALENCIA JERRY L & JULIE E	6	14,269.00	1,028,832	1,356,025
6	1404693	C & S DEVELOPMENTS INC	19	6,696.00	497,101	633,064
7	1478939	WALKER RICHARD J & ALLISON A	3	6,128.00	441,897	711,940
8	1529822	HOWELL MALI & IAN	1	6,031.00	434,838	622,762
9	1322589	ALEXANDER RYAN E & LYNETTE R	1	5,944.00	433,257	496,716
10	1514040	RIEGER JUNE E & WESLEY T	1	5,882.00	424,054	635,747
10	1479623	LOWELL INVESTMENT PROPERTIES LLC	3	5,882.00	422,394	737,561

The software application we use to process property tax information in Lane County, Ascend, assigns party numbers to each individual listed on an account. When new records are entered or current records are updated, the system checks for an exact match on the name. If an exact match is found, the same party number is assigned. If no exact match is found, a new party number is assigned.



Rank	Party Number	TaxPayer Name	# of Parcels	Tax Amount	Assessed Amt	Market Amt
1	1423392	CENTURYLINK	3	34,086.00	2,228,000	2,228,000
2	1511237	OAKRIDGE HOSPITALITY MANAGEMENT LLC	2	23,838.00	1,493,309	2,105,812
3	1183127	UNION PACIFIC RAILROAD CO	6	23,163.00	1,451,000	3,954,799
4	1504685	HOOFRIDGE LLC	5	22,273.00	1,398,950	1,750,712
5	1522984	SKINNER JOHN	4	19,002.00	1,190,405	2,146,171
6	1490574	HILAND RANCH PROPERTIES INC	19	14,436.00	918,073	918,073
7	1323165	STAUB BROTHERS LLC	2	12,216.00	765,314	1,174,523
8	1434546	MONTE VISTA PARTNERS LLC	44	11,619.00	736,009	1,720,038
9	1388029	RICHARDSON ROBERT L & JUDITH J	3	11,531.00	723,381	1,152,361
10	1087173	J DAVIDSON & SONS CONST CO INC	1	11,238.00	734,577	734,577

The software application we use to process property tax information in Lane County, Ascend, assigns party numbers to each individual listed on an account. When new records are entered or current records are updated, the system checks for an exact match on the name. If an exact match is found, the same party number is assigned. If no exact match is found, a new party number is assigned.



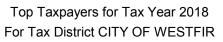
Rank	Party Number	TaxPayer Name	# of Parcels	Tax Amount	Assessed Amt	Market Amt
1	1400229	IP EAT THREE LLC	20	3,758,318.00	307,230,254	309,263,212
2	1138124	PEACEHEALTH	25	1,694,776.00	473,085,851	749,554,472
3	1511214	BRFI GATEWAY LLC	6	1,306,031.00	75,125,501	98,448,012
4	1311822	MCKENZIE WILLAMETTE REGIONAL MEDICAL CTR	2	1,130,423.00	63,108,805	92,401,907
5	1537010	PACIFICSOURCE PROPERTIES LLC	2	749,394.00	42,839,994	42,839,994
6	1507552	ROSBORO COMPANY LLC	12	648,178.00	37,849,980	38,075,524
7	1483352	BORDEN CHEMICAL INC	7	512,377.00	29,941,115	29,988,811
8	1474940	HSRE NW SPEC CLINICS MOB LLC	1	496,323.00	29,542,738	45,629,137
9	1365794	UNITED STATES BAKERY	11	488,688.00	29,386,258	30,300,636
10	1391914	RC SPRINGFIELD 2007 LLC	1	473,055.00	27,042,740	27,042,740

The software application we use to process property tax information in Lane County, Ascend, assigns party numbers to each individual listed on an account. When new records are entered or current records are updated, the system checks for an exact match on the name. If an exact match is found, the same party number is assigned. If no exact match is found, a new party number is assigned.

Top Taxpayers for Tax Year 2018 For Tax District CITY OF VENETA

Rank	Party Number	TaxPayer Name	# of Parcels	Tax Amount	Assessed Amt	Market Amt
1	1448969	LULULLC	2	111,520.00	6,437,816	6,437,816
2	1382259	ATR LAND LLC	28	83,075.00	4,643,724	7,336,792
3	1423392	CENTURYLINK	4	48,915.00	2,824,000	2,824,000
4	1334741	SHALIMAR MOBILE HOME PARK LLC	2	47,953.00	2,606,557	3,077,770
5	1433067	HOLTE ARDIS	2	38,318.00	2,166,711	2,244,875
6	1301093	HAMMER-VENETA LLC	1	37,855.00	2,057,664	3,496,871
7	1053068	EMERALD PUD	4	31,454.00	1,817,000	1,817,000
8	1389148	FERN RIDGE SELF STORAGE LLC	5	28,088.00	1,563,211	2,770,642
9	1494696	SOCIETY OF ST.PIUS X SOUTHWEST DISTRICT INC	3	24,461.00	1,329,683	2,069,135
10	1524445	PEACOCK I LLC	4	23,686.00	1,287,552	2,012,821

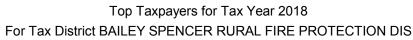
The software application we use to process property tax information in Lane County, Ascend, assigns party numbers to each individual listed on an account. When new records are entered or current records are updated, the system checks for an exact match on the name. If an exact match is found, the same party number is assigned. If no exact match is found, a new party number is assigned.



Rank	Party Number	TaxPayer Name	# of Parcels	Tax Amount	Assessed Amt	Market Amt
1	1528359	HENDERSON FAMILY LIVING TRUST	3	5,183.00	286,917	438,581
2	1246696	PACKARD KELLY & SUE	2	4,946.00	273,768	479,299
3	1525379	CHARLES S ROSS FAMILY TRUST	2	4,684.00	259,274	440,830
4	1468418	ROBERT & KATHERINE BISHOP TRUST	1	4,496.00	248,978	281,619
5	1035489	COLLINS KAYE M	1	4,319.00	239,965	268,713
6	1423392	CENTURYLINK	1	3,779.00	232,000	232,000
7	1157265	SCHABTACH ERIC	4	3,510.00	194,351	340,525
8	1514645	LEWELLEN CHAD L	1	3,355.00	144,220	196,498
9	1499712	EVANS RICHARD III & MARY ANN	1	3,318.00	214,821	232,754
10	1320251	SHEARER RICHARD A & AMY J	1	3,148.00	174,281	238,506

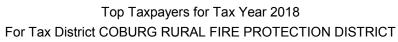
The software application we use to process property tax information in Lane County, Ascend, assigns party numbers to each individual listed on an account. When new records are entered or current records are updated, the system checks for an exact match on the name. If an exact match is found, the same party number is assigned. If no exact match is found, a new party number is assigned.





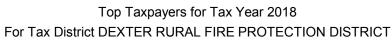
Rank	Party Number	TaxPayer Name	# of Parcels	Tax Amount	Assessed Amt	Market Amt
1	1394771	LANZ BRENT S	2	17,279.00	1,319,381	2,906,949
2	1449843	CASTELLI-MCCOURT ANDREA L	1	12,229.00	373,960	455,751
3	1464039	BODEN DISCLAIMER TRUST	4	11,060.00	844,549	1,324,585
4	1423740	WOLFE MICHAEL L & DENISE L	1	9,914.00	825,225	1,228,778
5	1443745	CHAPPELL JAY H	1	9,616.00	811,227	986,012
6	1506578	HIRONS JOHN L	1	9,026.00	689,184	1,186,027
7	1219733	MONTGOMERY DENISE CUDDEBACK	1	9,017.00	726,349	931,063
8	1150277	RIEDMAN RICHARD M	2	8,812.00	672,916	1,110,039
9	1500192	GREAT CIRCLE TRUST	1	8,793.00	671,437	1,105,635
10	1295644	VELARDE JOAN K	1	8,206.00	680,518	823,862

The software application we use to process property tax information in Lane County, Ascend, assigns party numbers to each individual listed on an account. When new records are entered or current records are updated, the system checks for an exact match on the name. If an exact match is found, the same party number is assigned. If no exact match is found, a new party number is assigned.



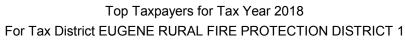
Rank	Party Number	TaxPayer Name	# of Parcels	Tax Amount	Assessed Amt	Market Amt
1	1475892	APEL EXTRUSIONS INC	4	273,213.00	18,173,963	19,463,330
2	1284376	COBURG 5 LLC	7	156,516.00	5,385,994	9,671,919
3	1508760	REARS MFG CO	2	126,139.00	7,884,693	11,173,480
4	1518328	CHAIRMAN WAY LLC	4	100,143.00	6,764,376	6,935,119
5	1053068	EMERALD PUD	5	100,135.00	9,751,000	9,751,000
6	1317494	GEORGIA 01 LLC	3	88,177.00	5,768,457	7,076,602
7	1430928	LOJO PROPERTIES LLC	3	84,901.00	5,307,996	8,005,037
8	1475593	REARS MANUFACTURING COMPANY	3	74,182.00	5,053,808	5,053,980
9	1494237	EUGENE PREMIER RV RESORT LLC	4	72,750.00	4,546,283	11,101,384
10	1520473	BROOKFIELD HOLDINGS LLC	11	71,504.00	850,647	1,216,948

The software application we use to process property tax information in Lane County, Ascend, assigns party numbers to each individual listed on an account. When new records are entered or current records are updated, the system checks for an exact match on the name. If an exact match is found, the same party number is assigned. If no exact match is found, a new party number is assigned.



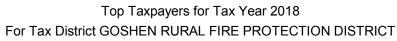
Rank	Party Number	TaxPayer Name	# of Parcels	Tax Amount	Assessed Amt	Market Amt
1	1053068	EMERALD PUD	3	36,844.00	3,324,000	3,324,000
2	1189065	BJ REAL PROPERTIES LLC	5	13,587.00	1,170,534	1,652,133
3	1133147	ON THE WAY INC	3	12,516.00	1,082,965	1,390,816
4	1437642	SHEPARD INVESTMENT GROUP LLC	1	10,081.00	869,976	2,041,568
5	1468082	TIMOTHY CLINE LIVING TRUST	1	9,967.00	860,174	1,007,336
6	1489159	DEXTER OAKS COOPERATIVE	3	9,546.00	823,963	1,366,836
7	1532634	DEX RANCH LLC	3	9,311.00	803,651	1,141,902
8	1318196	GREEN JAMES A & BETH L	1	8,968.00	794,298	824,081
9	1411819	CHARTER COMMUNICATIONS	1	8,663.00	763,000	801,130
10	1415155	WILLETT TIMOTHY CHARLES & MICHELLE EBLE	1	8,404.00	725,274	1,083,896

The software application we use to process property tax information in Lane County, Ascend, assigns party numbers to each individual listed on an account. When new records are entered or current records are updated, the system checks for an exact match on the name. If an exact match is found, the same party number is assigned. If no exact match is found, a new party number is assigned.



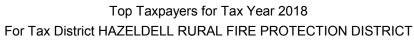
Rank	Party Number	TaxPayer Name	# of Parcels	Tax Amount	Assessed Amt	Market Amt
1	1295932	FISHER BROADCASTING-OREGON TV LLC	4	45,742.00	3,906,048	4,327,133
2	1432248	JDN PROPERTIES II LLC	2	23,713.00	1,802,111	3,261,577
3	1400856	ZAUNER RONALD & MARGO GREENE	3	18,511.00	1,416,369	2,026,820
4	1471969	SINCLAIR TELEVISION OF OREGON LLC	1	18,459.00	1,654,848	1,654,848
5	1473778	JAIMY ISUANI TRUST	1	18,247.00	1,377,647	2,123,956
6	1400194	VERIZON COMMUNICATIONS	1	17,702.00	1,587,000	1,587,000
7	1099026	KOSEK PETER	1	16,550.00	1,353,812	1,643,618
8	1326728	HAUGLAND ALEXANDER D	2	15,375.00	1,194,405	1,591,475
9	1319553	KIEFER JOHN P II & CORINNE R	1	14,482.00	1,093,405	1,618,537
10	1497770	LOW-BEER ANTHONY	1	13,682.00	1,027,956	1,602,949

The software application we use to process property tax information in Lane County, Ascend, assigns party numbers to each individual listed on an account. When new records are entered or current records are updated, the system checks for an exact match on the name. If an exact match is found, the same party number is assigned. If no exact match is found, a new party number is assigned.



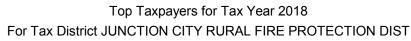
Rank	Party Number	TaxPayer Name	# of Parcels	Tax Amount	Assessed Amt	Market Amt
1	1208942	JOHNSON CRUSHERS INTERNATIONAL INC	7	145,677.00	13,931,283	13,946,119
2	1053068	EMERALD PUD	7	101,001.00	9,597,000	9,597,000
3	1193655	WILLAMETTE BEVERAGE CO INC	7	74,506.00	6,867,448	8,815,554
4	1355457	GOSHEN FOREST PRODUCTS	2	40,894.00	3,912,740	3,912,740
5	1518407	NORTHWEST PIPELINE LLC	4	40,751.00	3,339,200	3,339,200
6	1130492	NORTHWEST NATURAL GAS CO	5	40,280.00	3,182,000	3,182,000
7	1434807	HENTON COLBY	8	35,745.00	3,418,384	3,491,226
8	1400194	VERIZON COMMUNICATIONS	4	31,365.00	1,929,000	1,929,000
9	1404462	WEYERHAEUSER NR COMPANY	6	25,272.00	2,317,213	4,399,826
10	1324243	SOUTH EUGENE STORAGE LLC	2	24,445.00	2,235,516	5,042,116

The software application we use to process property tax information in Lane County, Ascend, assigns party numbers to each individual listed on an account. When new records are entered or current records are updated, the system checks for an exact match on the name. If an exact match is found, the same party number is assigned. If no exact match is found, a new party number is assigned.




Rank	Party Number	TaxPayer Name	# of Parcels	Tax Amount	Assessed Amt	Market Amt
1	1523663	LIFE AFTER WORK LLC	4	15,996.00	1,390,389	3,362,340
2	1533127	STEPHENS TREVOR R	8	6,690.00	584,173	840,717
3	1032804	CIRCLE BAR PROPRIETARY	1	5,831.00	508,171	591,646
4	1012172	BATCHELOR DAVID M & JANET L	1	4,692.00	405,000	454,457
5	1334236	CARSON MATTHEW	1	4,513.00	241,670	329,751
6	1135140	OWEN WILLIAM W JR	2	4,486.00	393,579	450,799
7	1301836	BRIEGLEB KENNETH B & DIANE M	1	4,471.00	389,654	463,760
8	1125157	MOSES BRUCE R & JAN E	1	4,441.00	405,334	462,332
9	1328591	FRELICH PETER R	1	4,366.00	380,536	463,204
10	1069863	GRIFFITH WARREN G	1	4,181.00	381,194	393,243

The software application we use to process property tax information in Lane County, Ascend, assigns party numbers to each individual listed on an account. When new records are entered or current records are updated, the system checks for an exact match on the name. If an exact match is found, the same party number is assigned. If no exact match is found, a new party number is assigned.



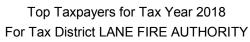
Rank	Party Number	TaxPayer Name	# of Parcels	Tax Amount	Assessed Amt	Market Amt
1	1490447	WINNEBAGO INDUSTRIES INC	8	202,121.00	12,081,190	13,136,516
2	1053068	EMERALD PUD	8	172,216.00	15,975,000	15,975,000
3	1224271	MID-VALLEY PROPERTIES OF OREGON LLC	1	116,859.00	7,029,942	9,696,779
4	1002559	ACTA LTD	11	88,471.00	5,252,185	9,130,288
5	1423392	CENTURYLINK	11	82,357.00	5,766,000	5,766,000
6	1155477	SAFEWAY INC STORE #386	2	72,458.00	4,364,839	4,985,221
7	1130492	NORTHWEST NATURAL GAS CO	7	66,144.00	4,922,000	4,922,000
8	1353924	LOCHMEAD DAIRY INC	2	63,877.00	4,170,405	4,170,405
9	1455486	FC RANGER RE JUNCTION CITY (OR) LLC	1	63,632.00	3,923,019	3,923,019
10	1457922	4 HIM FOOD GROUP LLC	6	62,550.00	9,433,989	10,138,819

The software application we use to process property tax information in Lane County, Ascend, assigns party numbers to each individual listed on an account. When new records are entered or current records are updated, the system checks for an exact match on the name. If an exact match is found, the same party number is assigned. If no exact match is found, a new party number is assigned.



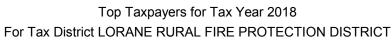
Rank	Party Number	TaxPayer Name	# of Parcels	Tax Amount	Assessed Amt	Market Amt
1	1480728	BIG D LOGGING	1	6,018.00	558,726	558,726
2	1090371	JOHNSON DAVID ALAN & JANET M	1	4,116.00	377,970	425,899
3	1318747	TOFTEMARK VIGGO & KAREN L	2	3,787.00	358,205	479,493
4	1441006	CROY JEFFREY F	3	3,779.00	337,480	453,271
5	1170537	STEINHAUER SAMUEL R & J L	1	3,744.00	334,211	434,668
6	1509989	BOTTENSEK MATTHEW T & BRITTANY	3	3,738.00	316,099	454,530
7	1432352	OBERLANDER LAKE HOUSE LLC	1	3,633.00	326,918	382,902
8	1386233	HATCH DEBBIE LYNN & JEFFREY	4	3,618.00	324,488	403,678
9	1326005	HUNTER PHILLIP M & CHERYL A	1	3,607.00	316,111	416,530
10	1351423	GEE DANIEL T	1	3,585.00	320,045	573,959

The software application we use to process property tax information in Lane County, Ascend, assigns party numbers to each individual listed on an account. When new records are entered or current records are updated, the system checks for an exact match on the name. If an exact match is found, the same party number is assigned. If no exact match is found, a new party number is assigned.



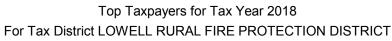
Rank	Party Number	TaxPayer Name	# of Parcels	Tax Amount	Assessed Amt	Market Amt
1	1160295	SENECA SAWMILL CO	13	855,210.00	79,786,692	82,257,816
2	1415747	SENECA SUSTAINABLE ENERGY LLC	5	474,527.00	44,346,850	44,346,850
3	1160801	SFPP LP	20	339,714.00	31,711,549	32,690,614
4	1053068	EMERALD PUD	13	202,618.00	17,132,000	17,132,000
5	1465552	ATTUNE FOODS LLC	2	189,347.00	17,695,416	17,695,416
6	1382435	GEORGIA PACIFIC CHEMICALS LLC	3	181,965.00	16,945,117	17,074,526
7	1423392	CENTURYLINK	21	156,295.00	12,744,000	12,744,000
8	1433725	NORTHWEST HARDWOODS INC	8	152,287.00	14,172,273	14,868,542
9	1402532	PETERSON PACIFIC CORP	3	136,204.00	12,563,360	13,801,900
10	1427234	STATES INDUSTRIES LLC	7	133,108.00	12,429,276	13,231,038

The software application we use to process property tax information in Lane County, Ascend, assigns party numbers to each individual listed on an account. When new records are entered or current records are updated, the system checks for an exact match on the name. If an exact match is found, the same party number is assigned. If no exact match is found, a new party number is assigned.



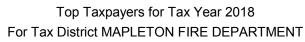
Rank	Party Number	TaxPayer Name	# of Parcels	Tax Amount	Assessed Amt	Market Amt
1	1241900	KING ESTATE WINERY LIMITED PARTNERSHIP	6	22,378.00	1,789,019	4,124,379
2	1053068	EMERALD PUD	1	14,873.00	1,426,000	1,426,000
3	1459754	KESTER LINDE G	1	9,263.00	813,195	969,658
4	1372998	TANDROW JAMES M	2	7,082.00	561,757	824,231
5	1355407	DVORAK RICHARD T	1	7,017.00	559,154	842,146
6	1030335	CERNOZUBOV-DIGMAN KATARINA	2	6,379.00	579,892	916,150
7	1116314	MCDONALD BRUCE & B J	1	5,374.00	454,603	595,158
8	1105364	LEWELLEN MICHAEL D	2	5,126.00	418,919	572,287
9	1118381	MCNUTT JAMES P & MARGARET S	1	4,851.00	430,745	489,210
10	1524008	LONG JOHN A & ROSE-LONG JENNIFER L	1	4,849.00	423,241	496,937

The software application we use to process property tax information in Lane County, Ascend, assigns party numbers to each individual listed on an account. When new records are entered or current records are updated, the system checks for an exact match on the name. If an exact match is found, the same party number is assigned. If no exact match is found, a new party number is assigned.



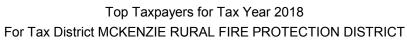
Rank	Party Number	TaxPayer Name	# of Parcels	Tax Amount	Assessed Amt	Market Amt
1	1429718	FALL CREEK STEWART FARM LLC	1	30,589.00	2,612,107	4,355,199
2	1423392	CENTURYLINK	4	27,332.00	2,295,000	2,295,000
3	1182000	TU-MAC INC	1	22,136.00	1,704,300	1,704,300
4	1108464	LOWELL INDUSTRIAL DEVELOPMENT	3	17,947.00	1,381,855	1,381,855
5	1531449	GEORGE LIVING TRUST	7	15,461.00	1,026,511	1,645,396
6	1116544	MCDOUGAL NORMAN N	4	14,677.00	1,253,739	1,844,087
7	1350307	VALENCIA JERRY L & JULIE E	6	14,269.00	1,028,832	1,356,025
8	1399994	HAYDEN LYNETTE A	1	12,167.00	1,064,144	1,257,774
9	1053068	EMERALD PUD	1	10,719.00	990,000	990,000
10	1163571	SIMPSON KERNEY J	1	10,550.00	900,912	1,117,802

The software application we use to process property tax information in Lane County, Ascend, assigns party numbers to each individual listed on an account. When new records are entered or current records are updated, the system checks for an exact match on the name. If an exact match is found, the same party number is assigned. If no exact match is found, a new party number is assigned.



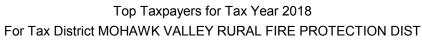
Rank	Party Number	TaxPayer Name	# of Parcels	Tax Amount	Assessed Amt	Market Amt
1	1030269	CENTRAL LINCOLN PUD	6	27,884.00	2,561,000	2,561,000
2	1423392	CENTURYLINK	5	17,562.00	1,602,000	1,602,000
3	1042502	DAVIDSON INDUSTRIES INC	12	16,958.00	1,529,769	1,691,988
4	1455440	SIUSLAW LAND AND CATTLE LLC	11	13,159.00	1,107,107	1,591,322
5	1034283	COAST ROAD CONSTRUCTION INC	1	11,716.00	1,058,274	1,058,274
6	1411819	CHARTER COMMUNICATIONS	2	8,376.00	775,400	814,150
7	1400194	VERIZON COMMUNICATIONS	1	6,512.00	617,000	617,000
8	1524286	FOX LEGACY LLC	6	6,444.00	548,858	695,935
9	1400205	AT&T INC	1	5,586.00	504,600	504,600
10	1011687	BARROWS RICHARD L & C L	2	5,377.00	275,712	412,658

The software application we use to process property tax information in Lane County, Ascend, assigns party numbers to each individual listed on an account. When new records are entered or current records are updated, the system checks for an exact match on the name. If an exact match is found, the same party number is assigned. If no exact match is found, a new party number is assigned.



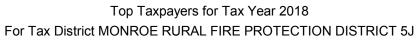
Rank	Party Number	TaxPayer Name	# of Parcels	Tax Amount	Assessed Amt	Market Amt
1	1423392	CENTURYLINK	3	23,185.00	2,294,000	2,294,000
2	1497643	MCKENZIE DEERHORN LANDING LLC	26	22,520.00	2,090,923	3,043,321
3	1463948	41496 MCKENZIE LLC	1	15,823.00	1,513,279	1,562,874
4	1271701	ROSCOE DIVINE LLC	6	15,246.00	1,408,889	2,035,292
5	1400194	VERIZON COMMUNICATIONS	2	14,230.00	1,463,000	1,463,000
6	1393527	BECK JOINT TRUST	1	14,205.00	1,318,199	1,709,155
7	1473775	MAXWELL WILSON FAMILY TRUST	1	12,390.00	1,286,751	2,216,491
8	1442697	DAVID & SANDRA OSWALT IRREVOCABLE TRUST	2	12,376.00	1,148,620	1,359,193
9	1316839	LEWELLEN MIRIAM C	3	11,773.00	1,092,651	1,511,523
10	1269285	THOMASON ARLEN R TE	3	11,577.00	1,114,833	1,135,771

The software application we use to process property tax information in Lane County, Ascend, assigns party numbers to each individual listed on an account. When new records are entered or current records are updated, the system checks for an exact match on the name. If an exact match is found, the same party number is assigned. If no exact match is found, a new party number is assigned.



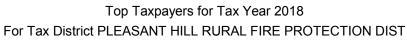
Rank	Party Number	TaxPayer Name	# of Parcels	Tax Amount	Assessed Amt	Market Amt
1	1053068	EMERALD PUD	6	125,547.00	11,492,000	11,492,000
2	1423392	CENTURYLINK	7	13,464.00	1,162,000	1,162,000
3	1168827	SPRINGFIELD COUNTRY CLUB	7	12,902.00	1,222,004	1,241,393
4	1193650	WILLAMETTANS INC	2	12,403.00	1,037,718	2,560,381
5	1489838	KAREN G WEISSMAN-REID REVOKABLE TRUST	2	12,391.00	1,015,799	1,278,972
6	1489210	SPRINGFIELD RV & BOAT STORAGE LLC	5	12,338.00	1,118,285	1,862,842
7	1448388	ALC2 PROPERTIES LLC	2	12,236.00	1,108,818	1,540,056
8	1425690	CLAEYS DONALD W & KATHLEEN O	1	10,785.00	917,428	1,068,423
9	1178760	THOMPSON JAMES E & LEEANN	1	10,731.00	994,872	1,102,282
10	1221381	MORRIS FAMILY TRUST	2	10,590.00	953,718	1,555,422

The software application we use to process property tax information in Lane County, Ascend, assigns party numbers to each individual listed on an account. When new records are entered or current records are updated, the system checks for an exact match on the name. If an exact match is found, the same party number is assigned. If no exact match is found, a new party number is assigned.



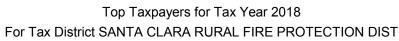
Rank	Party Number	TaxPayer Name	# of Parcels	Tax Amount	Assessed Amt	Market Amt
1	1123154	MONROE GOLF LLC	4	24,488.00	2,140,662	2,193,797
2	1097251	KITCHEN RICHARD C & JEAN M	1	6,252.00	579,268	697,848
3	1388856	HAGEY DAVID E & LAURA	1	5,318.00	498,046	970,351
4	1365760	MASSEY PAUL W	1	5,296.00	495,957	954,306
5	1101879	LANGENDOERFER ANGELA	1	5,281.00	439,220	638,068
6	1071229	HABBESTAD GEORGE D & J M	1	4,813.00	405,322	603,263
7	1458588	HARRIS MICHAEL A & CONNIE S	1	4,801.00	424,422	519,892
8	1448297	ANDERSEN ROBERT V & AMANDA LEBRUN	2	4,791.00	403,541	628,964
9	1483618	DRAKE A DALLICE & ROUX DAVID	1	4,690.00	432,998	544,306
10	1529211	STRODA TONY LEE	2	4,364.00	367,574	1,078,460

The software application we use to process property tax information in Lane County, Ascend, assigns party numbers to each individual listed on an account. When new records are entered or current records are updated, the system checks for an exact match on the name. If an exact match is found, the same party number is assigned. If no exact match is found, a new party number is assigned.



Rank	Party Number	TaxPayer Name	# of Parcels	Tax Amount	Assessed Amt	Market Amt
1	1053068	EMERALD PUD	3	93,842.00	9,132,000	9,132,000
2	1116556	MCDOUGAL RICHARD N	2	38,873.00	3,291,291	3,291,291
3	1130492	NORTHWEST NATURAL GAS CO	3	28,317.00	2,768,000	2,768,000
4	1395860	ZIEMSKI GLENN	1	20,607.00	1,912,341	2,211,433
5	1474873	BELLA CASA MHC LLC	2	18,519.00	1,718,671	3,157,359
6	1467826	PISGAH PUBLIC MARKET LLC	9	18,061.00	1,737,048	1,798,715
7	1391778	WILEY MOUNTAIN INC	2	15,542.00	1,510,139	1,510,139
8	1423392	CENTURYLINK	3	13,404.00	1,306,000	1,306,000
9	1434439	FRANKLIN GERALD R JR & TRINA	1	12,487.00	1,158,852	1,676,847
10	1418564	LIGHT BEARERS MINISTRY	2	12,361.00	1,889,673	1,889,673

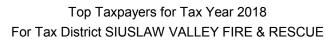
The software application we use to process property tax information in Lane County, Ascend, assigns party numbers to each individual listed on an account. When new records are entered or current records are updated, the system checks for an exact match on the name. If an exact match is found, the same party number is assigned. If no exact match is found, a new party number is assigned.



Rank	Party Number	TaxPayer Name	# of Parcels	Tax Amount	Assessed Amt	Market Amt
1	1044955	DELTA PROPERTY CO	42	97,648.00	9,104,219	13,787,077
2	1130492	NORTHWEST NATURAL GAS CO	11	56,332.00	5,473,000	5,473,000
3	1172149	STOR N LOK WAREHOUSES INC	2	25,981.00	2,130,040	4,517,582
4	1423392	CENTURYLINK	8	20,013.00	1,975,000	1,975,000
5	1447208	JUST A MERE FARM LIVING TRUST	2	15,697.00	139,953	380,409
6	1533662	ATKINS DALE E & JILL A	1	14,676.00	1,203,216	1,818,874
7	1013045	BEAT CLYDE R & NORMA J	12	12,165.00	1,006,605	2,359,780
8	1044509	DEFOE RONALD MAJOR	2	10,458.00	1,007,677	1,355,162
9	1154699	RUSH JANICE M	4	9,476.00	777,011	1,193,504
10	1067786	GOSS DARLENE L	1	9,307.00	763,035	1,411,400

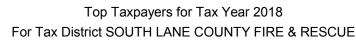
The software application we use to process property tax information in Lane County, Ascend, assigns party numbers to each individual listed on an account. When new records are entered or current records are updated, the system checks for an exact match on the name. If an exact match is found, the same party number is assigned. If no exact match is found, a new party number is assigned.





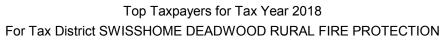
Rank	Party Number	TaxPayer Name	# of Parcels	Tax Amount	Assessed Amt	Market Amt
1	1030269	CENTRAL LINCOLN PUD	21	299,815.00	25,703,000	25,703,000
2	1411819	CHARTER COMMUNICATIONS	3	175,926.00	13,188,500	13,847,572
3	1225849	FRED MEYER STORES INC	1	127,815.00	9,139,221	11,278,779
4	1395935	SPRUCE PARTNERS LLC	16	109,128.00	7,850,308	8,784,326
5	1423392	CENTURYLINK	7	78,137.00	5,976,000	5,976,000
6	1155476	SAFEWAY INC STORE #363	1	71,895.00	5,140,765	7,843,959
7	1134039	OREGON PACIFIC BANKING CO	3	63,278.00	4,530,387	4,836,935
8	1399084	HANSON ROBERT J	8	48,695.00	3,484,130	4,634,464
9	1532697	L GARY & E LORETTA HOAGLAND FAMILY TRUST	4	45,386.00	3,265,375	3,510,159
10	1468045	RW RAD FLORENCE LLC	1	42,220.00	3,078,602	3,078,602

The software application we use to process property tax information in Lane County, Ascend, assigns party numbers to each individual listed on an account. When new records are entered or current records are updated, the system checks for an exact match on the name. If an exact match is found, the same party number is assigned. If no exact match is found, a new party number is assigned.



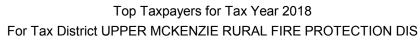
Rank	Party Number	TaxPayer Name	# of Parcels	Tax Amount	Assessed Amt	Market Amt
1	1404462	WEYERHAEUSER NR COMPANY	10	482,703.00	45,740,859	46,053,920
2	1053068	EMERALD PUD	9	276,676.00	24,528,975	24,547,778
3	1423392	CENTURYLINK	16	218,572.00	15,491,000	15,491,000
4	1236746	WAL-MART REAL ESTATE BUSINESS TRUST	1	192,892.00	10,512,872	17,173,796
5	1411819	CHARTER COMMUNICATIONS	4	178,823.00	11,037,300	11,588,869
6	1130492	NORTHWEST NATURAL GAS CO	10	163,720.00	12,192,000	12,192,000
7	1135628	PACIFICORP (PP&L)	13	134,482.00	9,930,000	9,930,000
8	1155475	SAFEWAY INC STORE #1458	3	97,035.00	5,393,489	5,979,807
9	1410565	GREGORY A FALK LLC	1	87,538.00	4,770,983	7,777,648
10	1334690	PLISKA INVESTMENTS LLC	27	81,350.00	5,503,041	7,823,472

The software application we use to process property tax information in Lane County, Ascend, assigns party numbers to each individual listed on an account. When new records are entered or current records are updated, the system checks for an exact match on the name. If an exact match is found, the same party number is assigned. If no exact match is found, a new party number is assigned.



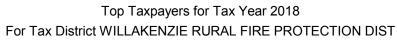
Rank	Party Number	TaxPayer Name	# of Parcels	Tax Amount	Assessed Amt	Market Amt
1	1281847	DIVERSIFIED WOOD RESOURCES LLC	6	16,380.00	1,389,211	1,433,161
2	1174913	SWISSHOME ENTERPRISES INC	4	10,174.00	794,150	1,389,529
3	1261537	DON WILBUR LIMITED PARTNERSHIP	2	5,288.00	421,550	468,842
4	1306272	HARRY HERBERT L & KATHERINE L	2	4,998.00	397,866	493,211
5	1030269	CENTRAL LINCOLN PUD	3	4,899.00	422,000	422,000
6	1528377	JOHN & JULIE ROLLIN FAMILY TRUST	2	3,701.00	284,157	392,794
7	1113303	MARY COE UPCHURCH TRUST	1	3,646.00	290,256	406,663
8	1436931	SIMONS THERESA A & JAMES F	1	3,241.00	252,732	331,673
9	1025465	BURNETT GERRY	3	2,825.00	228,340	291,737
10	1503061	AVRAMIDIS DIMITRI A	1	2,822.00	233,014	233,014

The software application we use to process property tax information in Lane County, Ascend, assigns party numbers to each individual listed on an account. When new records are entered or current records are updated, the system checks for an exact match on the name. If an exact match is found, the same party number is assigned. If no exact match is found, a new party number is assigned.



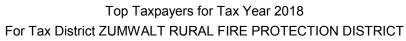
Rank	Party Number	TaxPayer Name	# of Parcels	Tax Amount	Assessed Amt	Market Amt
1	1446827	INTERNATIONAL SPORTS TRAINING CENTER LLC	1	18,406.00	2,108,332	2,108,332
2	1193369	WILEY MTN INC	2	16,383.00	1,822,503	2,331,992
3	1423392	CENTURYLINK	3	12,969.00	1,363,000	1,363,000
4	1365321	RUGGERI JAMES L & CAROL B	9	10,914.00	1,234,349	1,293,512
5	1407649	DAY HOWARD M	1	9,154.00	980,983	1,108,217
6	1126260	MURPHY JUDITH P	2	8,113.00	861,568	1,027,714
7	1508562	PERKINS MCKENZIE 56743 LLC	2	8,011.00	850,579	1,113,786
8	1452468	SKY BLUE MANAGEMENT LLC	1	8,003.00	856,836	1,003,062
9	1066083	GIUSTINA BROS	1	7,707.00	831,970	1,100,665
10	1411819	CHARTER COMMUNICATIONS	1	7,575.00	763,000	801,130

The software application we use to process property tax information in Lane County, Ascend, assigns party numbers to each individual listed on an account. When new records are entered or current records are updated, the system checks for an exact match on the name. If an exact match is found, the same party number is assigned. If no exact match is found, a new party number is assigned.



Rank	Party Number	TaxPayer Name	# of Parcels	Tax Amount	Assessed Amt	Market Amt
1	1461501	PACIFICSOURCE	1	36,535.00	3,128,031	3,128,031
2	1428943	PARKSIDE MHC LLC	2	31,101.00	2,502,755	2,876,781
3	1130492	NORTHWEST NATURAL GAS CO	5	26,427.00	2,206,000	2,206,000
4	1501391	ENRIQUE RODRIGUEZ REVOCABLE LIVING TRUST	3	23,359.00	1,832,313	2,355,435
5	1377062	CPM DEVELOPMENT CORPORATION	3	22,346.00	1,913,280	1,913,280
6	1386036	E S & G LP	3	21,707.00	1,743,188	2,719,356
7	1397608	EUGENE SAND CONSTRUCTION INC	1	16,511.00	1,413,650	1,413,650
8	1419193	KNIFE RIVER CORPORATION - NORTHWEST	3	15,994.00	1,136,701	1,374,024
9	1518407	NORTHWEST PIPELINE LLC	6	13,607.00	1,165,000	1,165,000
10	1193269	WILDISH LAND CO	4	13,561.00	984,914	2,541,214

The software application we use to process property tax information in Lane County, Ascend, assigns party numbers to each individual listed on an account. When new records are entered or current records are updated, the system checks for an exact match on the name. If an exact match is found, the same party number is assigned. If no exact match is found, a new party number is assigned.



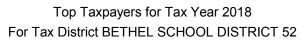
Rank	Party Number	TaxPayer Name	# of Parcels	Tax Amount	Assessed Amt	Market Amt
1	1444038	BARTELS PACKING INC	1	31,553.00	2,934,908	2,934,908
2	1491746	KAY & JUDY TOOLSON JOINT REVOCABLE TRUST	2	15,844.00	1,219,831	2,616,465
3	1021152	BRAUN DREW H & AVALON A	1	11,760.00	901,442	1,287,074
4	1258619	FED EX GROUND PCKG SYSTEM INC	1	11,661.00	1,084,694	1,084,694
5	1237105	DECALESTA DARAN M & PAMELA L	1	11,657.00	953,929	1,182,113
6	1251317	WEINER AUSTIN L	2	11,172.00	1,006,550	2,064,140
7	1521534	OLGYAY JOY C & TALIAFERRO WILLIAM R	3	10,624.00	453,573	1,083,419
8	1034785	COGSWELL CURTIS M & HELEN M	6	10,421.00	881,157	1,635,647
9	1400194	VERIZON COMMUNICATIONS	1	9,958.00	909,000	909,000
10	1494071	FIERKE BRIAN	1	9,862.00	755,976	1,092,625

The software application we use to process property tax information in Lane County, Ascend, assigns party numbers to each individual listed on an account. When new records are entered or current records are updated, the system checks for an exact match on the name. If an exact match is found, the same party number is assigned. If no exact match is found, a new party number is assigned.

Top Taxpayers for Tax Year 2018 For Tax District ALSEA SCHOOL DISTRICT 7J

Rank Party Num	nber TaxPayer Name	# of Parcels	Tax Amount	Assessed Amt	Market Amt
1 1253045	WEYERHAEUSER COMPANY	10	6,327.00	880,062	1,324,403

The software application we use to process property tax information in Lane County, Ascend, assigns party numbers to each individual listed on an account. When new records are entered or current records are updated, the system checks for an exact match on the name. If an exact match is found, the same party number is assigned. If no exact match is found, a new party number is assigned.



Rank	Party Number	TaxPayer Name	# of Parcels	Tax Amount	Assessed Amt	Market Amt
1	1400194	VERIZON COMMUNICATIONS	4	1,112,148.00	66,681,000	66,681,000
2	1404462	WEYERHAEUSER NR COMPANY	9	938,024.00	56,145,960	56,637,912
3	1160295	SENECA SAWMILL CO	14	858,693.00	80,188,918	82,660,042
4	1437642	SHEPARD INVESTMENT GROUP LLC	51	530,030.00	31,072,365	42,282,644
5	1415747	SENECA SUSTAINABLE ENERGY LLC	5	474,527.00	44,346,850	44,346,850
6	1506655	COMMONS AT PILOT BUTTE LLC	2	362,136.00	21,173,095	39,198,416
7	1390150	FLAKEBOARD AMERICA LTD	4	361,097.00	21,596,257	21,747,621
8	1160801	SFPP LP	20	339,256.00	31,670,449	32,649,514
9	1175319	TAFT GROUP I INC	2	298,346.00	17,450,640	29,247,714
10	1119877	METROPOLITAN LIFE INS CO	3	280,903.00	16,561,295	31,081,456

The software application we use to process property tax information in Lane County, Ascend, assigns party numbers to each individual listed on an account. When new records are entered or current records are updated, the system checks for an exact match on the name. If an exact match is found, the same party number is assigned. If no exact match is found, a new party number is assigned.

Top Taxpayers for Tax Year 2018 For Tax District BLACHLY SCHOOL DISTRICT 90

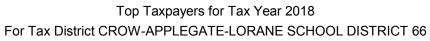
Rank	Party Number	TaxPayer Name	# of Parcels	Tax Amount	Assessed Amt	Market Amt
1	1253045	WEYERHAEUSER COMPANY	92	46,869.00	5,751,719	9,848,042
2	1480728	BIG D LOGGING	1	6,018.00	558,726	558,726
3	1506762	FRANKLIN-CLARKSON TIMBER CO LLC	6	5,440.00	669,761	1,009,071
4	1455957	GAMACHE NATHAN & SARA	6	5,304.00	522,979	850,546

The software application we use to process property tax information in Lane County, Ascend, assigns party numbers to each individual listed on an account. When new records are entered or current records are updated, the system checks for an exact match on the name. If an exact match is found, the same party number is assigned. If no exact match is found, a new party number is assigned.

Top Taxpayers for Tax Year 2018 For Tax District CRESWELL SCHOOL DISTRICT 40

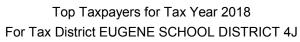
Rank	Party Number	TaxPayer Name	# of Parcels	Tax Amount	Assessed Amt	Market Amt
1	1423392	CENTURYLINK	9	125,699.00	9,499,000	9,499,000
2	1053068	EMERALD PUD	5	87,315.00	7,191,000	7,191,000
3	1334690	PLISKA INVESTMENTS LLC	27	81,350.00	5,503,041	7,823,472
4	1411819	CHARTER COMMUNICATIONS	2	69,332.00	4,823,700	5,064,756
5	1130492	NORTHWEST NATURAL GAS CO	5	54,803.00	4,179,000	4,179,000
6	1224388	MALK LLC	4	49,914.00	3,341,715	6,007,868
7	1518407	NORTHWEST PIPELINE LLC	6	47,642.00	3,940,352	3,968,800
8	1135628	PACIFICORP (PP&L)	7	43,552.00	3,642,000	3,642,000
9	1527648	TKC CCXXXIII LLC	2	42,531.00	2,846,826	5,286,177
10	1389872	RIVERWOOD MHC LLC	2	38,846.00	3,170,099	4,945,092

The software application we use to process property tax information in Lane County, Ascend, assigns party numbers to each individual listed on an account. When new records are entered or current records are updated, the system checks for an exact match on the name. If an exact match is found, the same party number is assigned. If no exact match is found, a new party number is assigned.



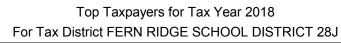
Rank	Party Number	TaxPayer Name	# of Parcels	Tax Amount	Assessed Amt	Market Amt
1	1477944	ROSEBURG RESOURCES CO	201	201,734.00	19,387,813	31,939,010
2	1241900	KING ESTATE WINERY LIMITED PARTNERSHIP	11	120,601.00	13,650,820	17,372,367
3	1253045	WEYERHAEUSER COMPANY	81	73,330.00	7,047,685	12,505,404
4	1507552	ROSBORO COMPANY LLC	9	50,620.00	5,145,952	5,151,288
5	1053068	EMERALD PUD	5	28,129.00	2,790,000	2,790,000
6	1261335	KING ESTATE WINERY LP	2	20,138.00	2,460,438	2,468,463
7	1515452	RICHARDSON WADE DANIEL	2	15,068.00	494,580	670,612
8	1021858	BRIGGS HILL INVESTMENTS INC	2	14,923.00	1,488,510	1,488,510
9	1449331	LRT I LLC	15	13,914.00	1,342,085	2,026,766
10	1459754	KESTER LINDE G	3	12,911.00	1,136,191	1,563,242

The software application we use to process property tax information in Lane County, Ascend, assigns party numbers to each individual listed on an account. When new records are entered or current records are updated, the system checks for an exact match on the name. If an exact match is found, the same party number is assigned. If no exact match is found, a new party number is assigned.



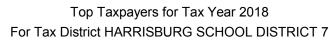
Rank	Party Number	TaxPayer Name	# of Parcels	Tax Amount	Assessed Amt	Market Amt
1	1138124	PEACEHEALTH	40	2,198,653.00	678,071,522	1,061,805,413
2	1359672	VALLEY RIVER CENTER	12	2,052,034.00	118,256,977	138,108,450
3	1423392	CENTURYLINK	37	1,627,488.00	98,948,000	98,948,000
4	1411830	COMCAST CORPORATION	3	1,453,803.00	85,351,400	85,351,400
5	1230342	MCKAY INVESTMENT COMPANY LLC	7	1,208,087.00	65,106,378	96,229,253
6	1312855	CHASE VILLAGE LLC	4	812,102.00	42,801,284	71,234,702
7	1130492	NORTHWEST NATURAL GAS CO	28	796,573.00	51,743,000	51,743,000
8	1437642	SHEPARD INVESTMENT GROUP LLC	43	794,126.00	42,616,659	67,273,127
9	1537010	PACIFICSOURCE PROPERTIES LLC	2	749,394.00	42,839,994	42,839,994
10	1462302	ACC OP LLC GARDEN AVENUE	3	718,430.00	37,822,341	71,591,702

The software application we use to process property tax information in Lane County, Ascend, assigns party numbers to each individual listed on an account. When new records are entered or current records are updated, the system checks for an exact match on the name. If an exact match is found, the same party number is assigned. If no exact match is found, a new party number is assigned.



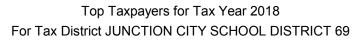
Rank	Party Number	TaxPayer Name	# of Parcels	Tax Amount	Assessed Amt	Market Amt
1	1477944	ROSEBURG RESOURCES CO	124	134,381.00	12,686,040	19,992,287
2	1053068	EMERALD PUD	9	121,755.00	9,496,000	9,496,000
3	1448969	LU LU LLC	2	111,520.00	6,437,816	6,437,816
4	1435198	SENECA NOTI LLC	17	89,775.00	7,584,147	8,091,063
5	1382259	ATR LAND LLC	28	83,075.00	4,643,724	7,336,792
6	1423392	CENTURYLINK	11	65,592.00	4,261,000	4,261,000
7	1334741	SHALIMAR MOBILE HOME PARK LLC	2	47,953.00	2,606,557	3,077,770
8	1057190	FERN RIDGE SHORES LLC	3	44,246.00	3,564,075	4,621,183
9	1433067	HOLTE ARDIS	2	38,318.00	2,166,711	2,244,875
10	1301093	HAMMER-VENETA LLC	1	37,855.00	2,057,664	3,496,871

The software application we use to process property tax information in Lane County, Ascend, assigns party numbers to each individual listed on an account. When new records are entered or current records are updated, the system checks for an exact match on the name. If an exact match is found, the same party number is assigned. If no exact match is found, a new party number is assigned.



Rank	Party Number	TaxPayer Name	# of Parcels	Tax Amount	Assessed Amt	Market Amt
1	1053068	EMERALD PUD	3	40,876.00	4,114,000	4,114,000
2	1518407	NORTHWEST PIPELINE LLC	1	17,940.00	1,810,500	1,810,500
3	1076640	HAYWORTH FAMILY LTD PTRSHP	10	17,504.00	1,669,441	4,620,985
4	1468905	VALLEY FRESH FOOD INC	2	12,138.00	1,198,346	1,584,272
5	1110628	MAGNUSON NORMAN D & DEBRA K	1	8,596.00	819,576	915,986
6	1298019	HESCOCK KYLE V & LISA B	1	6,592.00	628,401	838,023
7	1314644	DETERING WALLACE GLEN	9	6,395.00	586,184	2,404,779
8	1511108	RUTHERFORD JUSTIN D & TANJA G	2	6,282.00	596,977	896,096
9	1456860	SPURLOCK BENJAMIN	1	6,221.00	593,182	788,268
10	1076642	HAYWORTH FARMS INC	4	5,776.00	550,908	1,915,001

The software application we use to process property tax information in Lane County, Ascend, assigns party numbers to each individual listed on an account. When new records are entered or current records are updated, the system checks for an exact match on the name. If an exact match is found, the same party number is assigned. If no exact match is found, a new party number is assigned.



Rank	Party Number	TaxPayer Name	# of Parcels	Tax Amount	Assessed Amt	Market Amt
1	1053068	EMERALD PUD	17	218,196.00	20,247,000	20,247,000
2	1490447	WINNEBAGO INDUSTRIES INC	8	202,121.00	12,081,190	13,136,516
3	1224271	MID-VALLEY PROPERTIES OF OREGON LLC	1	116,859.00	7,029,942	9,696,779
4	1423392	CENTURYLINK	20	91,246.00	6,638,000	6,638,000
5	1002559	ACTA LTD	11	88,471.00	5,252,185	9,130,288
6	1130492	NORTHWEST NATURAL GAS CO	16	76,465.00	5,857,000	5,857,000
7	1155477	SAFEWAY INC STORE #386	2	72,458.00	4,364,839	4,985,221
8	1353924	LOCHMEAD DAIRY INC	2	63,877.00	4,170,405	4,170,405
9	1455486	FC RANGER RE JUNCTION CITY (OR) LLC	1	63,632.00	3,923,019	3,923,019
10	1457922	4 HIM FOOD GROUP LLC	6	62,550.00	9,433,989	10,138,819

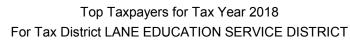
The software application we use to process property tax information in Lane County, Ascend, assigns party numbers to each individual listed on an account. When new records are entered or current records are updated, the system checks for an exact match on the name. If an exact match is found, the same party number is assigned. If no exact match is found, a new party number is assigned.

Top Taxpayers for Tax Year 2018 For Tax District LANE COMMUNITY COLLEGE

Rank	Party Number	TaxPayer Name	# of Parcels	Tax Amount	Assessed Amt	Market Amt
1	1400229	IP EAT THREE LLC	23	3,759,088.00	307,312,289	309,437,302
2	1423392	CENTURYLINK	190	2,938,362.00	194,881,000	194,881,000
3	1138124	PEACEHEALTH	51	2,232,126.00	680,802,598	1,066,589,888
4	1359672	VALLEY RIVER CENTER	12	2,052,034.00	118,256,977	138,108,450
5	1411830	COMCAST CORPORATION	7	1,861,720.00	110,043,900	110,043,900
6	1437642	SHEPARD INVESTMENT GROUP LLC	205	1,803,844.00	101,359,303	148,910,316
7	1400194	VERIZON COMMUNICATIONS	60	1,753,199.00	110,555,000	110,555,000
8	1130492	NORTHWEST NATURAL GAS CO	89	1,605,648.00	109,010,000	109,010,000
9	1404462	WEYERHAEUSER NR COMPANY	40	1,503,455.00	112,813,809	117,809,039
10	1253045	WEYERHAEUSER COMPANY	1453	1,342,694.00	148,516,042	241,360,161

The software application we use to process property tax information in Lane County, Ascend, assigns party numbers to each individual listed on an account. When new records are entered or current records are updated, the system checks for an exact match on the name. If an exact match is found, the same party number is assigned. If no exact match is found, a new party number is assigned.

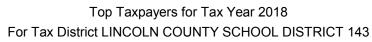




Rank	Party Number	TaxPayer Name	# of Parcels	Tax Amount	Assessed Amt	Market Amt
1	1400229	IP EAT THREE LLC	23	3,759,088.00	307,312,289	309,437,302
2	1423392	CENTURYLINK	185	2,937,719.00	194,817,000	194,817,000
3	1138124	PEACEHEALTH	51	2,232,126.00	680,802,598	1,066,589,888
4	1359672	VALLEY RIVER CENTER	12	2,052,034.00	118,256,977	138,108,450
5	1411830	COMCAST CORPORATION	7	1,861,720.00	110,043,900	110,043,900
6	1437642	SHEPARD INVESTMENT GROUP LLC	205	1,803,844.00	101,359,303	148,910,316
7	1400194	VERIZON COMMUNICATIONS	60	1,753,199.00	110,555,000	110,555,000
8	1130492	NORTHWEST NATURAL GAS CO	89	1,605,648.00	109,010,000	109,010,000
9	1404462	WEYERHAEUSER NR COMPANY	40	1,503,455.00	112,813,809	117,809,039
10	1253045	WEYERHAEUSER COMPANY	1453	1,342,694.00	148,516,042	241,360,161

The software application we use to process property tax information in Lane County, Ascend, assigns party numbers to each individual listed on an account. When new records are entered or current records are updated, the system checks for an exact match on the name. If an exact match is found, the same party number is assigned. If no exact match is found, a new party number is assigned.





Rank	Party Number	TaxPayer Name	# of Parcels	Tax Amount	Assessed Amt	Market Amt
1	1364754	SEA PERCH RV RESORT LLC	36	10,267.00	1,316,781	1,496,845
2	1338230	KLEMPAN KEN & JILL	1	9,503.00	1,213,121	1,513,835
3	1453606	OREGON RANCH HOUSE INC	1	9,500.00	1,212,774	1,357,653
4	1360745	ESSOE GABOR & KELLEY	1	8,232.00	1,049,815	1,119,336
5	1521396	KSV LLC	4	7,166.00	895,804	1,116,079
6	1101127	LAMPHEAR WILLIAM J & P J	1	6,754.00	859,809	924,506
7	1532016	ENDLESS SEA LLC	1	6,643.00	845,434	1,028,943
8	1416620	RAVAN KIP D & TERRI L	1	6,607.00	840,815	1,089,259
9	1030269	CENTRAL LINCOLN PUD	2	6,589.00	871,000	871,000
10	1095591	KESEY JOE H & SUSAN L	1	5,999.00	762,724	837,943

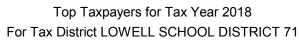
The software application we use to process property tax information in Lane County, Ascend, assigns party numbers to each individual listed on an account. When new records are entered or current records are updated, the system checks for an exact match on the name. If an exact match is found, the same party number is assigned. If no exact match is found, a new party number is assigned.



Top Taxpayers for Tax Year 2018 For Tax District LINN-BENTON-LINCOLN ESD

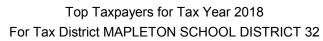
Rank	Party Number	TaxPayer Name	# of Parcels	Tax Amount	Assessed Amt	Market Amt
1	1053068	EMERALD PUD	3	40,876.00	4,114,000	4,114,000
2	1123154	MONROE GOLF LLC	6	26,927.00	2,383,473	2,459,882
3	1518407	NORTHWEST PIPELINE LLC	1	17,940.00	1,810,500	1,810,500
4	1076640	HAYWORTH FAMILY LTD PTRSHP	10	17,504.00	1,669,441	4,620,985
5	1468905	VALLEY FRESH FOOD INC	2	12,138.00	1,198,346	1,584,272
6	1364754	SEA PERCH RV RESORT LLC	36	10,267.00	1,316,781	1,496,845
7	1338230	KLEMPAN KEN & JILL	1	9,503.00	1,213,121	1,513,835
8	1453606	OREGON RANCH HOUSE INC	1	9,500.00	1,212,774	1,357,653
9	1110628	MAGNUSON NORMAN D & DEBRA K	1	8,596.00	819,576	915,986
10	1360745	ESSOE GABOR & KELLEY	1	8,232.00	1,049,815	1,119,336

The software application we use to process property tax information in Lane County, Ascend, assigns party numbers to each individual listed on an account. When new records are entered or current records are updated, the system checks for an exact match on the name. If an exact match is found, the same party number is assigned. If no exact match is found, a new party number is assigned.



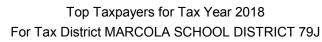
Rank	Party Number	TaxPayer Name	# of Parcels	Tax Amount	Assessed Amt	Market Amt
1	1253045	WEYERHAEUSER COMPANY	92	90,845.00	10,093,560	15,350,775
2	1423392	CENTURYLINK	6	46,594.00	4,648,000	4,648,000
3	1183127	UNION PACIFIC RAILROAD CO	2	37,694.00	4,182,000	11,398,325
4	1429718	FALL CREEK STEWART FARM LLC	1	30,589.00	2,612,107	4,355,199
5	1182000	TU-MAC INC	1	22,136.00	1,704,300	1,704,300
6	1116544	MCDOUGAL NORMAN N	8	19,483.00	1,756,944	2,678,235
7	1108464	LOWELL INDUSTRIAL DEVELOPMENT	3	17,947.00	1,381,855	1,381,855
8	1531449	GEORGE LIVING TRUST	7	15,461.00	1,026,511	1,645,396
9	1350307	VALENCIA JERRY L & JULIE E	6	14,269.00	1,028,832	1,356,025
10	1399994	HAYDEN LYNETTE A	2	12,238.00	1,064,768	1,309,600

The software application we use to process property tax information in Lane County, Ascend, assigns party numbers to each individual listed on an account. When new records are entered or current records are updated, the system checks for an exact match on the name. If an exact match is found, the same party number is assigned. If no exact match is found, a new party number is assigned.



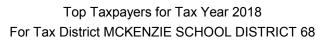
Rank	Party Number	TaxPayer Name	# of Parcels	Tax Amount	Assessed Amt	Market Amt
1	1506762	FRANKLIN-CLARKSON TIMBER CO LLC	124	87,274.00	8,825,295	14,092,931
2	1030269	CENTRAL LINCOLN PUD	18	38,982.00	3,633,000	3,633,000
3	1477944	ROSEBURG RESOURCES CO	35	22,723.00	2,342,166	3,709,419
4	1455440	SIUSLAW LAND AND CATTLE LLC	31	21,080.00	1,826,484	4,187,566
5	1314712	PLUM CREEK TIMBERLANDS LP	26	20,045.00	2,024,040	3,034,018
6	1423392	CENTURYLINK	13	19,555.00	1,818,000	1,818,000
7	1042502	DAVIDSON INDUSTRIES INC	14	17,683.00	1,599,523	2,081,473
8	1281847	DIVERSIFIED WOOD RESOURCES LLC	10	17,573.00	1,487,102	1,712,645
9	1444759	NEW GROWTH LLC	26	14,580.00	1,476,767	2,520,784
10	1034283	COAST ROAD CONSTRUCTION INC	1	11,716.00	1,058,274	1,058,274

The software application we use to process property tax information in Lane County, Ascend, assigns party numbers to each individual listed on an account. When new records are entered or current records are updated, the system checks for an exact match on the name. If an exact match is found, the same party number is assigned. If no exact match is found, a new party number is assigned.



Rank	Party Number	TaxPayer Name	# of Parcels	Tax Amount	Assessed Amt	Market Amt
1	1253045	WEYERHAEUSER COMPANY	161	219,114.00	22,756,472	36,431,786
2	1053068	EMERALD PUD	3	54,625.00	4,804,000	4,804,000
3	1193650	WILLAMETTANS INC	3	13,579.00	1,155,261	2,677,924
4	1423392	CENTURYLINK	5	11,495.00	983,000	983,000
5	1089293	JENSEN JERALD J & C D	2	9,658.00	793,499	1,331,852
6	1264831	RUTAN ROGER & KAREN	3	9,381.00	792,796	1,066,556
7	1385571	SELANDER RICHARD L & TONI M	1	8,786.00	755,160	887,621
8	1515676	POMEROY CHARLES EDWARD & MARCIA JENEAN	2	8,290.00	688,147	905,077
9	1497124	MORGAN KERRY P & MITCHELL P	1	7,809.00	652,971	707,187
10	1430924	WONDRA NORBERT F	2	7,359.00	627,473	808,426

The software application we use to process property tax information in Lane County, Ascend, assigns party numbers to each individual listed on an account. When new records are entered or current records are updated, the system checks for an exact match on the name. If an exact match is found, the same party number is assigned. If no exact match is found, a new party number is assigned.



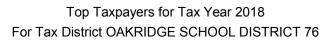
Rank	Party Number	TaxPayer Name	# of Parcels	Tax Amount	Assessed Amt	Market Amt
1	1253045	WEYERHAEUSER COMPANY	142	176,669.00	23,349,667	35,161,612
2	1506762	FRANKLIN-CLARKSON TIMBER CO LLC	110	69,415.00	8,933,292	13,956,995
3	1180201	TOKATEE LAND CO LTD PTRSHP	1	28,027.00	3,703,008	5,627,688
4	1446827	INTERNATIONAL SPORTS TRAINING CENTER LLC	2	20,282.00	2,340,767	2,452,400
5	1193369	WILEY MTN INC	4	19,081.00	2,163,957	3,652,356
6	1423392	CENTURYLINK	5	16,856.00	1,811,000	1,811,000
7	1066117	GIUSTINA LAND & TIMBER CO	29	12,726.00	1,683,308	3,041,110
8	1473775	MAXWELL WILSON FAMILY TRUST	2	12,467.00	1,287,597	2,587,766
9	1499228	BOWERS-QUESADA ANN P	2	11,736.00	1,238,409	1,343,094
10	1313761	FINNEY JAMES B JR	3	11,676.00	1,207,279	2,355,629

The software application we use to process property tax information in Lane County, Ascend, assigns party numbers to each individual listed on an account. When new records are entered or current records are updated, the system checks for an exact match on the name. If an exact match is found, the same party number is assigned. If no exact match is found, a new party number is assigned.

Top Taxpayers for Tax Year 2018 For Tax District MONROE SCHOOL DISTRICT 1J

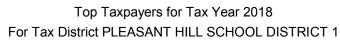
Rank	Party Number	TaxPayer Name	# of Parcels	Tax Amount	Assessed Amt	Market Amt
1	1123154	MONROE GOLF LLC	6	26,927.00	2,383,473	2,459,882
2	1101879	LANGENDOERFER ANGELA	1	5,281.00	439,220	638,068
3	1448297	ANDERSEN ROBERT V & AMANDA LEBRUN	3	5,167.00	431,465	918,705
4	1529211	STRODA TONY LEE	4	5,115.00	431,456	1,285,106

The software application we use to process property tax information in Lane County, Ascend, assigns party numbers to each individual listed on an account. When new records are entered or current records are updated, the system checks for an exact match on the name. If an exact match is found, the same party number is assigned. If no exact match is found, a new party number is assigned.



Rank	Party Number	TaxPayer Name	# of Parcels	Tax Amount	Assessed Amt	Market Amt
1	1183127	UNION PACIFIC RAILROAD CO	9	144,665.00	15,305,952	41,667,453
2	1423392	CENTURYLINK	6	91,889.00	9,124,000	9,124,000
3	1160304	SENECA TIMBER COMPANY LIMITED PTRSHP	54	62,027.00	7,079,927	10,672,905
4	1511237	OAKRIDGE HOSPITALITY MANAGEMENT LLC	2	23,838.00	1,493,309	2,105,812
5	1504685	HOOFRIDGE LLC	5	22,273.00	1,398,950	1,750,712
6	1522984	SKINNER JOHN	4	19,002.00	1,190,405	2,146,171
7	1181993	TTX COMPANY	3	18,087.00	2,158,100	2,158,100
8	1523663	LIFE AFTER WORK LLC	5	16,169.00	1,402,579	3,448,784
9	1457198	ZAYO GROUP LLC	4	15,529.00	1,768,600	1,768,600
10	1490574	HILAND RANCH PROPERTIES INC	19	14,436.00	918,073	918,073

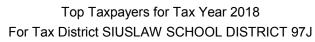
The software application we use to process property tax information in Lane County, Ascend, assigns party numbers to each individual listed on an account. When new records are entered or current records are updated, the system checks for an exact match on the name. If an exact match is found, the same party number is assigned. If no exact match is found, a new party number is assigned.



Rank	Party Number	TaxPayer Name	# of Parcels	Tax Amount	Assessed Amt	Market Amt
1	1053068	EMERALD PUD	8	141,865.00	13,481,000	13,481,000
2	1116556	MCDOUGAL RICHARD N	2	38,873.00	3,291,291	3,291,291
3	1130492	NORTHWEST NATURAL GAS CO	3	32,333.00	3,167,000	3,167,000
4	1253045	WEYERHAEUSER COMPANY	43	31,036.00	3,212,465	5,509,150
5	1183127	UNION PACIFIC RAILROAD CO	4	30,926.00	3,190,920	8,869,798
6	1066117	GIUSTINA LAND & TIMBER CO	37	27,291.00	2,823,461	5,036,617
7	1108033	LOST CREEK TIMBER	22	23,700.00	2,451,525	4,027,118
8	1395860	ZIEMSKI GLENN	2	22,607.00	2,109,384	2,449,782
9	1423392	CENTURYLINK	11	21,973.00	2,128,000	2,128,000
10	1474873	BELLA CASA MHC LLC	2	18,519.00	1,718,671	3,157,359

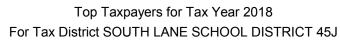
The software application we use to process property tax information in Lane County, Ascend, assigns party numbers to each individual listed on an account. When new records are entered or current records are updated, the system checks for an exact match on the name. If an exact match is found, the same party number is assigned. If no exact match is found, a new party number is assigned.





Rank	Party Number	TaxPayer Name	# of Parcels	Tax Amount	Assessed Amt	Market Amt
1	1030269	CENTRAL LINCOLN PUD	26	313,015.00	27,201,000	27,201,000
2	1411819	CHARTER COMMUNICATIONS	3	175,926.00	13,188,500	13,847,572
3	1225849	FRED MEYER STORES INC	1	127,815.00	9,139,221	11,278,779
4	1395935	SPRUCE PARTNERS LLC	16	109,128.00	7,850,308	8,784,326
5	1423392	CENTURYLINK	8	78,848.00	6,057,000	6,057,000
6	1155476	SAFEWAY INC STORE #363	1	71,895.00	5,140,765	7,843,959
7	1134039	OREGON PACIFIC BANKING CO	3	63,278.00	4,530,387	4,836,935
8	1159597	SEA LION CAVES	4	48,857.00	5,600,650	5,697,905
9	1399084	HANSON ROBERT J	8	48,695.00	3,484,130	4,634,464
10	1524327	APIC FLORENCE HOLDINGS LLC	82	48,329.00	3,541,461	4,813,454

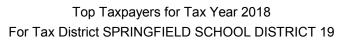
The software application we use to process property tax information in Lane County, Ascend, assigns party numbers to each individual listed on an account. When new records are entered or current records are updated, the system checks for an exact match on the name. If an exact match is found, the same party number is assigned. If no exact match is found, a new party number is assigned.



Rank	Party Number	TaxPayer Name	# of Parcels	Tax Amount	Assessed Amt	Market Amt
1	1253045	WEYERHAEUSER COMPANY	606	501,630.00	53,484,766	87,565,298
2	1404462	WEYERHAEUSER NR COMPANY	16	483,861.00	45,864,830	47,192,382
3	1053068	EMERALD PUD	6	195,954.00	18,231,975	18,250,778
4	1236746	WAL-MART REAL ESTATE BUSINESS TRUST	1	192,892.00	10,512,872	17,173,796
5	1135628	PACIFICORP (PP&L)	12	126,031.00	10,111,000	10,111,000
6	1130492	NORTHWEST NATURAL GAS CO	7	111,268.00	8,281,000	8,281,000
7	1411819	CHARTER COMMUNICATIONS	2	109,491.00	6,213,600	6,524,113
8	1423392	CENTURYLINK	10	98,418.00	6,671,000	6,671,000
9	1155475	SAFEWAY INC STORE #1458	3	97,035.00	5,393,489	5,979,807
10	1410565	GREGORY A FALK LLC	1	87,538.00	4,770,983	7,777,648

The software application we use to process property tax information in Lane County, Ascend, assigns party numbers to each individual listed on an account. When new records are entered or current records are updated, the system checks for an exact match on the name. If an exact match is found, the same party number is assigned. If no exact match is found, a new party number is assigned.





Rank	Party Number	TaxPayer Name	# of Parcels	Tax Amount	Assessed Amt	Market Amt
1	1400229	IP EAT THREE LLC	23	3,759,088.00	307,312,289	309,437,302
2	1511214	BRFI GATEWAY LLC	6	1,306,031.00	75,125,501	98,448,012
3	1311822	MCKENZIE WILLAMETTE REGIONAL MEDICAL CTR	2	1,130,423.00	63,108,805	92,401,907
4	1507552	ROSBORO COMPANY LLC	12	648,178.00	37,849,980	38,075,524
5	1483352	BORDEN CHEMICAL INC	8	512,843.00	29,974,247	30,052,551
6	1423392	CENTURYLINK	25	483,566.00	29,761,000	29,761,000
7	1437642	SHEPARD INVESTMENT GROUP LLC	103	454,565.00	25,380,097	35,330,964
8	1386711	COUNTRYSIDE PARTNERS SPRINGFIELD LLC	6	427,737.00	23,886,702	41,155,846
9	1096742	KINGSFORD MANUFACTURING CO	3	420,667.00	24,576,539	25,083,314
10	1411830	COMCAST CORPORATION	2	384,965.00	22,497,100	22,497,100

The software application we use to process property tax information in Lane County, Ascend, assigns party numbers to each individual listed on an account. When new records are entered or current records are updated, the system checks for an exact match on the name. If an exact match is found, the same party number is assigned. If no exact match is found, a new party number is assigned.

Top Taxpayers for Tax Year 2018 For Tax District BLUE RIVER WATER DISTRICT

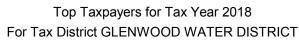
Rank	Party Number	TaxPayer Name	# of Parcels	Tax Amount	Assessed Amt	Market Amt
1	1423392	CENTURYLINK	2	10,927.00	1,129,000	1,129,000
2	1527283	DOROTHY L BEHM MARITAL TRUST	5	9,530.00	413,768	658,187
3	1411819	CHARTER COMMUNICATIONS	1	7,575.00	763,000	801,130
4	1407899	EARTH QUEST PARTNERS LLC	1	6,476.00	627,686	803,620
5	1534189	LOHMAN WILLIAM & SHARON J	1	5,568.00	538,775	646,152

The software application we use to process property tax information in Lane County, Ascend, assigns party numbers to each individual listed on an account. When new records are entered or current records are updated, the system checks for an exact match on the name. If an exact match is found, the same party number is assigned. If no exact match is found, a new party number is assigned.

Top Taxpayers for Tax Year 2018 For Tax District DEARBORN WATER CONTROL DISTRICT

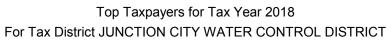
Rank	Party Number	TaxPayer Name	# of Parcels	Tax Amount	Assessed Amt	Market Amt
1	1488943	PFLUM MARTY & PATTY	1	5,043.00	256,615	364,671

The software application we use to process property tax information in Lane County, Ascend, assigns party numbers to each individual listed on an account. When new records are entered or current records are updated, the system checks for an exact match on the name. If an exact match is found, the same party number is assigned. If no exact match is found, a new party number is assigned.



Rank	Party Number	TaxPayer Name	# of Parcels	Tax Amount	Assessed Amt	Market Amt
1	1126862	MYRMO & SONS INC	2	65,733.00	4,168,541	4,168,541
2	1193668	WILLAMETTE GRAYSTONE INC	8	51,190.00	2,849,456	3,962,218
3	1401779	EUGENE MOBILE VILLAGE LLC	4	49,844.00	2,906,814	5,335,470
4	1164082	SIX SAC SELF-STORAGE CORP	4	49,128.00	2,864,906	3,935,454
5	1273631	GREEN VALLEY ENDEAVORS LLC	16	31,127.00	1,821,821	2,552,765
6	1224152	ROTH & ROTH DBA	5	30,765.00	1,828,907	2,932,793
7	1163994	WASTE CONNECTIONS INC	1	26,935.00	1,708,164	1,708,164
8	1268449	RIVERSIDE MOBILE HOME COURT LLC	1	25,571.00	1,491,167	2,315,664
9	1375834	COCHRAN FAMILY INVESTMENTS LP	2	25,124.00	1,465,109	2,269,727
10	1342101	SPRINGFIELD ECONOMIC DEVELOPMENT AGENCY	5	24,727.00	1,442,028	2,973,541

The software application we use to process property tax information in Lane County, Ascend, assigns party numbers to each individual listed on an account. When new records are entered or current records are updated, the system checks for an exact match on the name. If an exact match is found, the same party number is assigned. If no exact match is found, a new party number is assigned.



Rank	Party Number	TaxPayer Name	# of Parcels	Tax Amount	Assessed Amt	Market Amt
1	1160295	SENECA SAWMILL CO	14	858,693.00	80,188,918	82,660,042
2	1415747	SENECA SUSTAINABLE ENERGY LLC	5	474,527.00	44,346,850	44,346,850
3	1160801	SFPP LP	22	342,465.00	31,976,449	32,955,514
4	1501896	UNITED CONTINENTAL HOLDINGS INC	1	246,776.00	28,490,900	28,490,900
5	1225856	AIRPORT INDUSTRIAL PROPERTIES LLC	8	190,556.00	15,816,268	17,815,022
6	1465552	ATTUNE FOODS LLC	2	189,347.00	17,695,416	17,695,416
7	1382435	GEORGIA PACIFIC CHEMICALS LLC	3	181,965.00	16,945,117	17,074,526
8	1053068	EMERALD PUD	11	155,891.00	14,434,000	14,434,000
9	1433725	NORTHWEST HARDWOODS INC	8	152,287.00	14,172,273	14,868,542
10	1402532	PETERSON PACIFIC CORP	3	136,204.00	12,563,360	13,801,900

The software application we use to process property tax information in Lane County, Ascend, assigns party numbers to each individual listed on an account. When new records are entered or current records are updated, the system checks for an exact match on the name. If an exact match is found, the same party number is assigned. If no exact match is found, a new party number is assigned.

Top Taxpayers for Tax Year 2018 For Tax District MAPLETON WATER DISTRICT

Rank	Party Number	TaxPayer Name	# of Parcels	Tax Amount	Assessed Amt	Market Amt
1	1423392	CENTURYLINK	4	16,176.00	1,471,000	1,471,000
2	1030269	CENTRAL LINCOLN PUD	4	12,864.00	1,178,000	1,178,000
3	1034283	COAST ROAD CONSTRUCTION INC	1	11,716.00	1,058,274	1,058,274
4	1042502	DAVIDSON INDUSTRIES INC	6	10,924.00	985,745	989,790
5	1524286	FOX LEGACY LLC	7	6,516.00	554,009	762,117
6	1400205	AT&T INC	1	5,586.00	504,600	504,600
7	1011687	BARROWS RICHARD L & C L	2	5,377.00	275,712	412,658

The software application we use to process property tax information in Lane County, Ascend, assigns party numbers to each individual listed on an account. When new records are entered or current records are updated, the system checks for an exact match on the name. If an exact match is found, the same party number is assigned. If no exact match is found, a new party number is assigned.

The Top Taxpayer report is a summary of taxes paid per party number.



Top Taxpayers for Tax Year 2018 For Tax District MARCOLA WATER DISTRICT

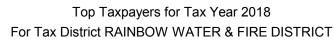
Rank	Party Number	TaxPayer Name	# of Parcels	Tax Amount	Assessed Amt	Market Amt
1	1423392	CENTURYLINK	4	10,544.00	897,000	897,000
2	1338357	GREEN FRIEDA G	10	7,260.00	630,331	1,113,827
3	1397568	PROPP GLORIA ABBOTT	7	6,739.00	547,634	680,086
4	1128513	NEU CHERYL	4	5,978.00	485,158	603,276
5	1053068	EMERALD PUD	2	5,624.00	476,000	476,000

The software application we use to process property tax information in Lane County, Ascend, assigns party numbers to each individual listed on an account. When new records are entered or current records are updated, the system checks for an exact match on the name. If an exact match is found, the same party number is assigned. If no exact match is found, a new party number is assigned.

Top Taxpayers for Tax Year 2018 For Tax District MCKENZIE PALISADES WATER SUPPLY CORP

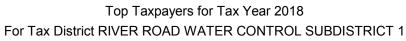
Rank	Party Number	TaxPayer Name	# of Parcels	Tax Amount	Assessed Amt	Market Amt
1	1486995	CALAVAN FAMILY LIVING TRUST	3	5,329.00	516,531	701,433

The software application we use to process property tax information in Lane County, Ascend, assigns party numbers to each individual listed on an account. When new records are entered or current records are updated, the system checks for an exact match on the name. If an exact match is found, the same party number is assigned. If no exact match is found, a new party number is assigned.



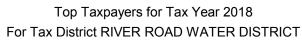
Rank	Party Number	TaxPayer Name	# of Parcels	Tax Amount	Assessed Amt	Market Amt
1	1130492	NORTHWEST NATURAL GAS CO	4	43,737.00	3,405,000	3,405,000
2	1430648	KOENIG THOMAS W	18	40,686.00	2,769,317	4,459,841
3	1044085	DEAN JOHN J & SANDRA G	2	9,902.00	674,066	981,679
4	1121377	MILLER MICHAEL P	3	8,900.00	690,023	987,879
5	1395017	PHILPOTT JEFFREY L	3	8,856.00	602,810	935,545
6	1433588	JOHNSON SHANE CURTIS	2	8,581.00	654,356	816,936
7	1524354	LINDA L SCHACHNER REVOCABLE TRUST	1	7,898.00	537,572	669,753
8	1020824	BRANCH JAMES A & VIRGINIA L	1	7,713.00	622,562	784,231
9	1334745	BEDORTHA PAUL M & LISA M	1	7,607.00	634,685	644,852
10	1423392	CENTURYLINK	4	7,513.00	564,000	564,000

The software application we use to process property tax information in Lane County, Ascend, assigns party numbers to each individual listed on an account. When new records are entered or current records are updated, the system checks for an exact match on the name. If an exact match is found, the same party number is assigned. If no exact match is found, a new party number is assigned.



Rank	Party Number	TaxPayer Name	# of Parcels	Tax Amount	Assessed Amt	Market Amt
1	1053068	EMERALD PUD	5	36,986.00	3,567,000	3,567,000
2	1411830	COMCAST CORPORATION	1	22,921.00	2,192,300	2,192,300
3	1460728	HENDERSON RANDY R	2	14,286.00	1,315,781	2,318,655
4	1108622	LPF LAND CO LLC	5	10,118.00	946,208	2,054,671
5	1400194	VERIZON COMMUNICATIONS	1	8,333.00	797,000	797,000
6	1506520	AVAKIAN QUARREN KORKY	1	8,019.00	738,531	989,265
7	1021721	BRICE BROS	7	7,950.00	732,328	2,040,265
8	1351431	SANDERS ROYAL T III & ANN IRENE	1	6,703.00	617,332	951,953
9	1435450	COWGILL MALON L & LOLA	1	6,057.00	557,913	955,733
10	1097721	KLOSTER WILLIAM C & MARIAN	4	6,026.00	555,146	1,421,943

The software application we use to process property tax information in Lane County, Ascend, assigns party numbers to each individual listed on an account. When new records are entered or current records are updated, the system checks for an exact match on the name. If an exact match is found, the same party number is assigned. If no exact match is found, a new party number is assigned.



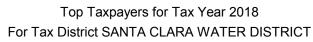
Rank	Party Number	TaxPayer Name	# of Parcels	Tax Amount	Assessed Amt	Market Amt
1	1423392	CENTURYLINK	3	161,613.00	11,458,000	11,458,000
2	1130492	NORTHWEST NATURAL GAS CO	3	60,429.00	4,285,000	4,285,000
3	1379248	GREYSTONE PROPERTIES LLC	9	47,914.00	2,957,905	4,452,444
4	1437642	SHEPARD INVESTMENT GROUP LLC	10	28,471.00	1,918,126	2,219,818
5	1150852	RIVER ROAD PROPERTIES LLC	1	19,405.00	1,197,936	1,809,084
6	1182501	TUSKI BRIAN J	6	17,978.00	1,190,302	1,459,796
7	1346652	LUJAN MELCHOR	5	13,822.00	1,058,511	1,576,647
8	1320108	KOURT LLC	5	13,238.00	891,549	1,024,106
9	1498280	JOHN & CLAUDIA HARDWICK REVOCABLE TRUST	5	13,003.00	900,509	1,014,877
10	1247495	PACIFIC WONDERLAND INVESTMENTS LLC	1	10,711.00	661,215	983,667

The software application we use to process property tax information in Lane County, Ascend, assigns party numbers to each individual listed on an account. When new records are entered or current records are updated, the system checks for an exact match on the name. If an exact match is found, the same party number is assigned. If no exact match is found, a new party number is assigned.

Top Taxpayers for Tax Year 2018 For Tax District ROW RIVER WATER DISTRICT

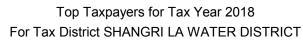
Rank	Party Number	TaxPayer Name	# of Parcels	Tax Amount	Assessed Amt	Market Amt
1	1364498	CARTER KELLY J FIX	1	5,412.00	571,145	778,981
2	1497564	ELAINE C ROBERTS TRUST	1	5,280.00	463,254	560,144

The software application we use to process property tax information in Lane County, Ascend, assigns party numbers to each individual listed on an account. When new records are entered or current records are updated, the system checks for an exact match on the name. If an exact match is found, the same party number is assigned. If no exact match is found, a new party number is assigned.



Rank	Party Number	TaxPayer Name	# of Parcels	Tax Amount	Assessed Amt	Market Amt
1	1130492	NORTHWEST NATURAL GAS CO	9	66,336.00	6,414,000	6,414,000
2	1172149	STOR N LOK WAREHOUSES INC	2	25,981.00	2,130,040	4,517,582
3	1423392	CENTURYLINK	6	20,381.00	2,008,000	2,008,000
4	1533662	ATKINS DALE E & JILL A	1	14,676.00	1,203,216	1,818,874
5	1528613	MARY ELLEN RILEY TRUST	6	10,317.00	894,337	1,276,254
6	1031930	CHITTIM BRIAN J	4	10,115.00	851,418	944,246
7	1154699	RUSH JANICE M	4	9,476.00	777,011	1,193,504
8	1067786	GOSS DARLENE L	1	9,307.00	763,035	1,411,400
9	1506319	STEIN JAMES & JEANNINE	1	9,294.00	161,993	270,866
10	1466347	SAI GOLDEN FOOD & GAS LLC	1	9,226.00	756,400	1,147,890

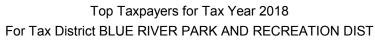
The software application we use to process property tax information in Lane County, Ascend, assigns party numbers to each individual listed on an account. When new records are entered or current records are updated, the system checks for an exact match on the name. If an exact match is found, the same party number is assigned. If no exact match is found, a new party number is assigned.



Rank	Party Number	TaxPayer Name	# of Parcels	Tax Amount	Assessed Amt	Market Amt
1	1375261	COSTAR GARRISON III & JANICE B	1	7,817.00	606,693	715,095
2	1535984	SPINGOLA NANCY	1	6,990.00	541,968	625,657
3	1164467	SLATE JAMES L & VIRGINIA C	1	6,090.00	471,549	602,706
4	1460550	HUGHES DIANE	1	5,809.00	449,522	565,774
5	1517270	BREEN MARY AMELIA	1	5,710.00	441,742	571,725
6	1478065	WIEDENMANN NATHAN & STACY	2	5,674.00	437,681	572,026
7	1327527	GASEN RICHARD C	1	5,541.00	428,568	540,263
8	1289514	BASKERVILLE MARK J & JENNIFER	2	5,387.00	416,512	656,067
9	1495805	SHEA FAMILY TRUST	1	5,122.00	395,765	469,065

The software application we use to process property tax information in Lane County, Ascend, assigns party numbers to each individual listed on an account. When new records are entered or current records are updated, the system checks for an exact match on the name. If an exact match is found, the same party number is assigned. If no exact match is found, a new party number is assigned.





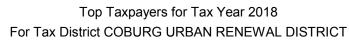
Rank	Party Number	TaxPayer Name	# of Parcels	Tax Amount	Assessed Amt	Market Amt
1	1423392	CENTURYLINK	2	10,927.00	1,129,000	1,129,000
2	1527283	DOROTHY L BEHM MARITAL TRUST	5	9,530.00	413,768	658,187
3	1411819	CHARTER COMMUNICATIONS	1	7,575.00	763,000	801,130
4	1407899	EARTH QUEST PARTNERS LLC	1	6,476.00	627,686	803,620
5	1534189	LOHMAN WILLIAM & SHARON J	1	5,568.00	538,775	646,152

The software application we use to process property tax information in Lane County, Ascend, assigns party numbers to each individual listed on an account. When new records are entered or current records are updated, the system checks for an exact match on the name. If an exact match is found, the same party number is assigned. If no exact match is found, a new party number is assigned.



Rank	Party Number	TaxPayer Name	# of Parcels	Tax Amount	Assessed Amt	Market Amt
1	1030269	CENTRAL LINCOLN PUD	36	344,774.00	30,259,000	30,259,000
2	1411819	CHARTER COMMUNICATIONS	5	184,302.00	13,963,900	14,661,722
3	1225849	FRED MEYER STORES INC	1	127,815.00	9,139,221	11,278,779
4	1395935	SPRUCE PARTNERS LLC	16	109,128.00	7,850,308	8,784,326
5	1423392	CENTURYLINK	14	96,928.00	7,713,000	7,713,000
6	1155476	SAFEWAY INC STORE #363	1	71,895.00	5,140,765	7,843,959
7	1134039	OREGON PACIFIC BANKING CO	3	63,278.00	4,530,387	4,836,935
8	1159597	SEA LION CAVES	4	48,857.00	5,600,650	5,697,905
9	1399084	HANSON ROBERT J	8	48,695.00	3,484,130	4,634,464
10	1524327	APIC FLORENCE HOLDINGS LLC	82	48,329.00	3,541,461	4,813,454

The software application we use to process property tax information in Lane County, Ascend, assigns party numbers to each individual listed on an account. When new records are entered or current records are updated, the system checks for an exact match on the name. If an exact match is found, the same party number is assigned. If no exact match is found, a new party number is assigned.



Rank	Party Number	TaxPayer Name	# of Parcels	Tax Amount	Assessed Amt	Market Amt
1	1475892	APEL EXTRUSIONS INC	4	273,213.00	18,173,963	19,463,330
2	1284376	COBURG 5 LLC	7	156,516.00	5,385,994	9,671,919
3	1508760	REARS MFG CO	2	126,139.00	7,884,693	11,173,480
4	1518328	CHAIRMAN WAY LLC	4	100,143.00	6,764,376	6,935,119
5	1317494	GEORGIA 01 LLC	3	88,177.00	5,768,457	7,076,602
6	1430928	LOJO PROPERTIES LLC	3	84,901.00	5,307,996	8,005,037
7	1475593	REARS MANUFACTURING COMPANY	3	74,182.00	5,053,808	5,053,980
8	1494237	EUGENE PREMIER RV RESORT LLC	4	72,750.00	4,546,283	11,101,384
9	1520473	BROOKFIELD HOLDINGS LLC	11	71,504.00	850,647	1,216,948
10	1181338	TRIAD MACHINERY INC	3	61,202.00	4,011,422	6,058,100

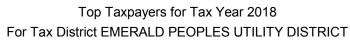
The software application we use to process property tax information in Lane County, Ascend, assigns party numbers to each individual listed on an account. When new records are entered or current records are updated, the system checks for an exact match on the name. If an exact match is found, the same party number is assigned. If no exact match is found, a new party number is assigned.



Top Taxpayers for Tax Year 2018 For Tax District DEXTER SANITARY DISTRICT

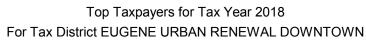
Rank	Party Number	TaxPayer Name	# of Parcels	Tax Amount	Assessed Amt	Market Amt
1	1437642	SHEPARD INVESTMENT GROUP LLC	1	10,081.00	869,976	2,041,568
2	1489159	DEXTER OAKS COOPERATIVE	3	9,546.00	823,963	1,366,836

The software application we use to process property tax information in Lane County, Ascend, assigns party numbers to each individual listed on an account. When new records are entered or current records are updated, the system checks for an exact match on the name. If an exact match is found, the same party number is assigned. If no exact match is found, a new party number is assigned.



Rank	Party Number	TaxPayer Name	# of Parcels	Tax Amount	Assessed Amt	Market Amt
1	1053068	EMERALD PUD	87	1,179,891.00	108,160,975	108,179,778
2	1404462	WEYERHAEUSER NR COMPANY	20	520,621.00	48,974,290	52,076,797
3	1253045	WEYERHAEUSER COMPANY	410	331,031.00	34,845,337	61,011,687
4	1475892	APEL EXTRUSIONS INC	4	273,213.00	18,173,963	19,463,330
5	1130492	NORTHWEST NATURAL GAS CO	34	264,029.00	22,807,000	22,807,000
6	1423392	CENTURYLINK	57	163,592.00	13,208,000	13,208,000
7	1208942	JOHNSON CRUSHERS INTERNATIONAL INC	6	141,070.00	13,490,493	13,505,329
8	1490447	WINNEBAGO INDUSTRIES INC	5	130,700.00	7,691,270	8,703,176
9	1508760	REARS MFG CO	2	126,139.00	7,884,693	11,173,480
10	1224271	MID-VALLEY PROPERTIES OF OREGON LLC	1	116,859.00	7,029,942	9,696,779

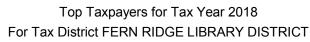
The software application we use to process property tax information in Lane County, Ascend, assigns party numbers to each individual listed on an account. When new records are entered or current records are updated, the system checks for an exact match on the name. If an exact match is found, the same party number is assigned. If no exact match is found, a new party number is assigned.



Rank	Party Number	TaxPayer Name	# of Parcels	Tax Amount	Assessed Amt	Market Amt
1	1359672	VALLEY RIVER CENTER	12	2,052,034.00	118,256,977	138,108,450
2	1423392	CENTURYLINK	7	1,475,808.00	86,654,000	86,654,000
3	1411830	COMCAST CORPORATION	1	1,452,097.00	85,182,500	85,182,500
4	1400194	VERIZON COMMUNICATIONS	5	1,447,613.00	86,192,000	86,192,000
5	1437642	SHEPARD INVESTMENT GROUP LLC	80	1,273,770.00	70,401,259	105,150,500
6	1230342	MCKAY INVESTMENT COMPANY LLC	7	1,208,087.00	65,106,378	96,229,253
7	1404462	WEYERHAEUSER NR COMPANY	8	936,685.00	55,991,363	56,483,315
8	1312855	CHASE VILLAGE LLC	4	812,102.00	42,801,284	71,234,702
9	1130492	NORTHWEST NATURAL GAS CO	7	741,768.00	43,690,000	43,690,000
10	1462302	ACC OP LLC GARDEN AVENUE	3	718,430.00	37,822,341	71,591,702

The software application we use to process property tax information in Lane County, Ascend, assigns party numbers to each individual listed on an account. When new records are entered or current records are updated, the system checks for an exact match on the name. If an exact match is found, the same party number is assigned. If no exact match is found, a new party number is assigned.

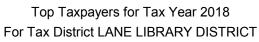




Rank	Party Number	TaxPayer Name	# of Parcels	Tax Amount	Assessed Amt	Market Amt
1	1477944	ROSEBURG RESOURCES CO	124	134,381.00	12,686,040	19,992,287
2	1053068	EMERALD PUD	9	121,755.00	9,496,000	9,496,000
3	1448969	LU LU LLC	2	111,520.00	6,437,816	6,437,816
4	1435198	SENECA NOTI LLC	17	89,775.00	7,584,147	8,091,063
5	1382259	ATR LAND LLC	28	83,075.00	4,643,724	7,336,792
6	1423392	CENTURYLINK	11	65,592.00	4,261,000	4,261,000
7	1334741	SHALIMAR MOBILE HOME PARK LLC	2	47,953.00	2,606,557	3,077,770
8	1057190	FERN RIDGE SHORES LLC	3	44,246.00	3,564,075	4,621,183
9	1433067	HOLTE ARDIS	2	38,318.00	2,166,711	2,244,875
10	1301093	HAMMER-VENETA LLC	1	37,855.00	2,057,664	3,496,871

The software application we use to process property tax information in Lane County, Ascend, assigns party numbers to each individual listed on an account. When new records are entered or current records are updated, the system checks for an exact match on the name. If an exact match is found, the same party number is assigned. If no exact match is found, a new party number is assigned.





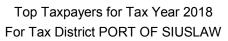
Rank	Party Number	TaxPayer Name	# of Parcels	Tax Amount	Assessed Amt	Market Amt
1	1423392	CENTURYLINK	9	125,699.00	9,499,000	9,499,000
2	1053068	EMERALD PUD	5	87,315.00	7,191,000	7,191,000
3	1334690	PLISKA INVESTMENTS LLC	27	81,350.00	5,503,041	7,823,472
4	1411819	CHARTER COMMUNICATIONS	2	69,332.00	4,823,700	5,064,756
5	1130492	NORTHWEST NATURAL GAS CO	5	54,803.00	4,179,000	4,179,000
6	1224388	MALK LLC	4	49,914.00	3,341,715	6,007,868
7	1518407	NORTHWEST PIPELINE LLC	6	47,642.00	3,940,352	3,968,800
8	1135628	PACIFICORP (PP&L)	7	43,552.00	3,642,000	3,642,000
9	1527648	TKC CCXXXIII LLC	2	42,531.00	2,846,826	5,286,177
10	1389872	RIVERWOOD MHC LLC	2	38,846.00	3,170,099	4,945,092

The software application we use to process property tax information in Lane County, Ascend, assigns party numbers to each individual listed on an account. When new records are entered or current records are updated, the system checks for an exact match on the name. If an exact match is found, the same party number is assigned. If no exact match is found, a new party number is assigned.

Top Taxpayers for Tax Year 2018 For Tax District LEBLEU SPECIAL ROAD DISTRICT

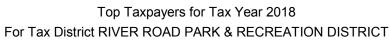
Rank	Party Number	TaxPayer Name	# of Parcels	Tax Amount	Assessed Amt	Market Amt
1	1231004	LACEFIELD WILLIAM R & PATRICIA E	2	8,490.00	674,970	968,930
2	1241898	KING EDWARD JAMES	2	8,012.00	709,615	901,909
3	1246857	HEDBERG CONSTANCE A & LAWRENCE E	2	6,733.00	589,824	755,072
4	1008628	AUSTIN DOUGLAS J	2	5,254.00	407,591	582,160

The software application we use to process property tax information in Lane County, Ascend, assigns party numbers to each individual listed on an account. When new records are entered or current records are updated, the system checks for an exact match on the name. If an exact match is found, the same party number is assigned. If no exact match is found, a new party number is assigned.



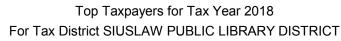
Rank	Party Number	TaxPayer Name	# of Parcels	Tax Amount	Assessed Amt	Market Amt
1	1030269	CENTRAL LINCOLN PUD	42	344,448.00	29,966,000	29,966,000
2	1477944	ROSEBURG RESOURCES CO	360	298,070.00	28,881,374	47,518,523
3	1411819	CHARTER COMMUNICATIONS	5	184,302.00	13,963,900	14,661,722
4	1225849	FRED MEYER STORES INC	1	127,815.00	9,139,221	11,278,779
5	1253045	WEYERHAEUSER COMPANY	185	126,550.00	13,304,188	23,138,168
6	1241900	KING ESTATE WINERY LIMITED PARTNERSHIP	9	120,203.00	13,634,792	17,225,264
7	1395935	SPRUCE PARTNERS LLC	16	109,128.00	7,850,308	8,784,326
8	1506762	FRANKLIN-CLARKSON TIMBER CO LLC	140	102,943.00	10,465,430	16,549,436
9	1423392	CENTURYLINK	27	99,932.00	8,015,000	8,015,000
10	1155476	SAFEWAY INC STORE #363	1	71,895.00	5,140,765	7,843,959

The software application we use to process property tax information in Lane County, Ascend, assigns party numbers to each individual listed on an account. When new records are entered or current records are updated, the system checks for an exact match on the name. If an exact match is found, the same party number is assigned. If no exact match is found, a new party number is assigned.



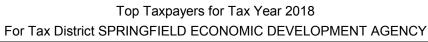
Rank	Party Number	TaxPayer Name	# of Parcels	Tax Amount	Assessed Amt	Market Amt
1	1423392	CENTURYLINK	4	161,803.00	11,472,000	11,472,000
2	1130492	NORTHWEST NATURAL GAS CO	4	64,164.00	4,559,000	4,559,000
3	1379248	GREYSTONE PROPERTIES LLC	9	47,914.00	2,957,905	4,452,444
4	1437642	SHEPARD INVESTMENT GROUP LLC	10	28,471.00	1,918,126	2,219,818
5	1150852	RIVER ROAD PROPERTIES LLC	1	19,405.00	1,197,936	1,809,084
6	1182501	TUSKI BRIAN J	6	17,978.00	1,190,302	1,459,796
7	1346652	LUJAN MELCHOR	5	13,822.00	1,058,511	1,576,647
8	1320108	KOURT LLC	5	13,238.00	891,549	1,024,106
9	1498280	JOHN & CLAUDIA HARDWICK REVOCABLE TRUST	5	13,003.00	900,509	1,014,877
10	1247495	PACIFIC WONDERLAND INVESTMENTS LLC	1	10,711.00	661,215	983,667

The software application we use to process property tax information in Lane County, Ascend, assigns party numbers to each individual listed on an account. When new records are entered or current records are updated, the system checks for an exact match on the name. If an exact match is found, the same party number is assigned. If no exact match is found, a new party number is assigned.



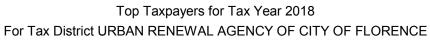
Rank	Party Number	TaxPayer Name	# of Parcels	Tax Amount	Assessed Amt	Market Amt
1	1030269	CENTRAL LINCOLN PUD	28	310,676.00	26,558,000	26,558,000
2	1411819	CHARTER COMMUNICATIONS	2	159,926.00	11,621,100	12,201,844
3	1225849	FRED MEYER STORES INC	1	127,815.00	9,139,221	11,278,779
4	1395935	SPRUCE PARTNERS LLC	16	109,128.00	7,850,308	8,784,326
5	1423392	CENTURYLINK	6	88,563.00	6,881,000	6,881,000
6	1155476	SAFEWAY INC STORE #363	1	71,895.00	5,140,765	7,843,959
7	1134039	OREGON PACIFIC BANKING CO	3	63,278.00	4,530,387	4,836,935
8	1399084	HANSON ROBERT J	8	48,695.00	3,484,130	4,634,464
9	1524327	APIC FLORENCE HOLDINGS LLC	82	48,329.00	3,541,461	4,813,454
10	1532697	L GARY & E LORETTA HOAGLAND FAMILY TRUST	4	45,386.00	3,265,375	3,510,159

The software application we use to process property tax information in Lane County, Ascend, assigns party numbers to each individual listed on an account. When new records are entered or current records are updated, the system checks for an exact match on the name. If an exact match is found, the same party number is assigned. If no exact match is found, a new party number is assigned.



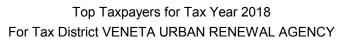
Rank	Party Number	TaxPayer Name	# of Parcels	Tax Amount	Assessed Amt	Market Amt
1	1400229	IP EAT THREE LLC	20	3,758,318.00	307,230,254	309,263,212
2	1138124	PEACEHEALTH	25	1,694,776.00	473,085,851	749,554,472
3	1511214	BRFI GATEWAY LLC	6	1,306,031.00	75,125,501	98,448,012
4	1311822	MCKENZIE WILLAMETTE REGIONAL MEDICAL CTR	2	1,130,423.00	63,108,805	92,401,907
5	1537010	PACIFICSOURCE PROPERTIES LLC	2	749,394.00	42,839,994	42,839,994
6	1507552	ROSBORO COMPANY LLC	12	648,178.00	37,849,980	38,075,524
7	1483352	BORDEN CHEMICAL INC	7	512,377.00	29,941,115	29,988,811
8	1474940	HSRE NW SPEC CLINICS MOB LLC	1	496,323.00	29,542,738	45,629,137
9	1365794	UNITED STATES BAKERY	11	488,688.00	29,386,258	30,300,636
10	1391914	RC SPRINGFIELD 2007 LLC	1	473,055.00	27,042,740	27,042,740

The software application we use to process property tax information in Lane County, Ascend, assigns party numbers to each individual listed on an account. When new records are entered or current records are updated, the system checks for an exact match on the name. If an exact match is found, the same party number is assigned. If no exact match is found, a new party number is assigned.



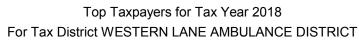
Rank	Party Number	TaxPayer Name	# of Parcels	Tax Amount	Assessed Amt	Market Amt
1	1411819	CHARTER COMMUNICATIONS	1	152,141.00	10,895,200	11,439,668
2	1030269	CENTRAL LINCOLN PUD	8	132,030.00	9,626,000	9,626,000
3	1225849	FRED MEYER STORES INC	1	127,815.00	9,139,221	11,278,779
4	1395935	SPRUCE PARTNERS LLC	16	109,128.00	7,850,308	8,784,326
5	1155476	SAFEWAY INC STORE #363	1	71,895.00	5,140,765	7,843,959
6	1423392	CENTURYLINK	2	66,596.00	4,856,000	4,856,000
7	1134039	OREGON PACIFIC BANKING CO	3	63,278.00	4,530,387	4,836,935
8	1399084	HANSON ROBERT J	8	48,695.00	3,484,130	4,634,464
9	1524327	APIC FLORENCE HOLDINGS LLC	82	48,329.00	3,541,461	4,813,454
10	1532697	L GARY & E LORETTA HOAGLAND FAMILY TRUST	4	45,386.00	3,265,375	3,510,159

The software application we use to process property tax information in Lane County, Ascend, assigns party numbers to each individual listed on an account. When new records are entered or current records are updated, the system checks for an exact match on the name. If an exact match is found, the same party number is assigned. If no exact match is found, a new party number is assigned.



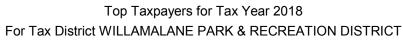
Rank	Party Number	TaxPayer Name	# of Parcels	Tax Amount	Assessed Amt	Market Amt
1	1448969	LULULLC	2	111,520.00	6,437,816	6,437,816
2	1382259	ATR LAND LLC	28	83,075.00	4,643,724	7,336,792
3	1423392	CENTURYLINK	4	48,915.00	2,824,000	2,824,000
4	1334741	SHALIMAR MOBILE HOME PARK LLC	2	47,953.00	2,606,557	3,077,770
5	1433067	HOLTE ARDIS	2	38,318.00	2,166,711	2,244,875
6	1301093	HAMMER-VENETA LLC	1	37,855.00	2,057,664	3,496,871
7	1053068	EMERALD PUD	5	31,553.00	1,825,000	1,825,000
8	1389148	FERN RIDGE SELF STORAGE LLC	5	28,088.00	1,563,211	2,770,642
9	1494696	SOCIETY OF ST.PIUS X SOUTHWEST DISTRICT INC	3	24,461.00	1,329,683	2,069,135
10	1524445	PEACOCK I LLC	4	23,686.00	1,287,552	2,012,821

The software application we use to process property tax information in Lane County, Ascend, assigns party numbers to each individual listed on an account. When new records are entered or current records are updated, the system checks for an exact match on the name. If an exact match is found, the same party number is assigned. If no exact match is found, a new party number is assigned.



Rank	Party Number	TaxPayer Name	# of Parcels	Tax Amount	Assessed Amt	Market Amt
1	1030269	CENTRAL LINCOLN PUD	44	351,997.00	30,834,000	30,834,000
2	1411819	CHARTER COMMUNICATIONS	5	184,302.00	13,963,900	14,661,722
3	1225849	FRED MEYER STORES INC	1	127,815.00	9,139,221	11,278,779
4	1395935	SPRUCE PARTNERS LLC	16	109,128.00	7,850,308	8,784,326
5	1423392	CENTURYLINK	19	98,099.00	7,838,000	7,838,000
6	1506762	FRANKLIN-CLARKSON TIMBER CO LLC	125	87,158.00	8,811,744	14,026,212
7	1155476	SAFEWAY INC STORE #363	1	71,895.00	5,140,765	7,843,959
8	1134039	OREGON PACIFIC BANKING CO	3	63,278.00	4,530,387	4,836,935
9	1444759	NEW GROWTH LLC	117	50,466.00	5,221,732	11,208,729
10	1159597	SEA LION CAVES	4	48,857.00	5,600,650	5,697,905

The software application we use to process property tax information in Lane County, Ascend, assigns party numbers to each individual listed on an account. When new records are entered or current records are updated, the system checks for an exact match on the name. If an exact match is found, the same party number is assigned. If no exact match is found, a new party number is assigned.



Rank	Party Number	TaxPayer Name	# of Parcels	Tax Amount	Assessed Amt	Market Amt
1	1400229	IP EAT THREE LLC	20	3,758,318.00	307,230,254	309,263,212
2	1138124	PEACEHEALTH	25	1,694,776.00	473,085,851	749,554,472
3	1511214	BRFI GATEWAY LLC	6	1,306,031.00	75,125,501	98,448,012
4	1311822	MCKENZIE WILLAMETTE REGIONAL MEDICAL CTR	2	1,130,423.00	63,108,805	92,401,907
5	1537010	PACIFICSOURCE PROPERTIES LLC	2	749,394.00	42,839,994	42,839,994
6	1507552	ROSBORO COMPANY LLC	12	648,178.00	37,849,980	38,075,524
7	1483352	BORDEN CHEMICAL INC	8	512,843.00	29,974,247	30,052,551
8	1474940	HSRE NW SPEC CLINICS MOB LLC	1	496,323.00	29,542,738	45,629,137
9	1365794	UNITED STATES BAKERY	11	488,688.00	29,386,258	30,300,636
10	1391914	RC SPRINGFIELD 2007 LLC	1	473,055.00	27,042,740	27,042,740

The software application we use to process property tax information in Lane County, Ascend, assigns party numbers to each individual listed on an account. When new records are entered or current records are updated, the system checks for an exact match on the name. If an exact match is found, the same party number is assigned. If no exact match is found, a new party number is assigned.